APPENDIX 1: Audit templates

Multi-functional Green spaces

(Amenity green spaces; green corridors, natural and semi-natural green spaces; outdoor sports facilities; parks and gardens)

Only fill in scores etc where appropriate

Quality scores

- 4: Space is fine as it is/high quality
- 3: Some improvements needed or average quality, mostly through better maintenance
- 2: Below average quality/some capital investment needed
- 1: Poor quality, major investment required
- 0: Facility or feature is missing, but needed
- x: Facility or feature is not needed in this space

Site details

Polygon ID Audit sheet number Local authority area Site name Main access (street name) Settlement Area of the Vale Site area in sq m (from GIS) Owner? (enter LA, Club, School, Private or Other) Primary purpose (AGS, CC, GC, NGS, OSF or PG) in CAPITALS Date of audit

Access (enter Y for one only)

Public access - free Public access - admission or hire charge De facto public access Shared/dual use education site Restricted access Access as part of Countryside Stewardship basis or similar No public access

Quality Audit

A Welcoming Place

Signage

Signs welcoming and clear including map if appropriate Easily seen and read directional signs in surrounding streets Information on events and activities, where appropriate Notice boards for Friends Group, where appropriate Welcoming sign at entrances, with details of management, opening hours etc Summary score for signage

Physical Access

Adequate secure car parking close to main entrances Adequate vehicular access for maintenance Clear exit routes from the space Hard surfaces well drained and suitable for buggies and wheelchairs Open sightlines into the space from entrances Pedestrian crossings close to main entrances on busy roads Secure cycle parking close to entrances, where appropriate Segregated internal cycle-ways, where appropriate *Summary score for physical access*


Inclusiveness


Accessible from neighbouring streets/parking by wheelchair All buildings open to the public accessible (disabled) Braille signage etc and sensory gardens as appropriate Designated disabled parking bays General accessibility for people with disabilities Summary score for inclusiveness


Design and Specification


Attractive, well designed space(s) with unique sense of place Appropriate planting Public art

Rugby









Active conservation including of historical features (e.g. buildings, tree avenues, statues) Attractiveness of boundaries Buildings appropriately designed and located Floodlighting or internal lighting for key buildings and features Well located benches and seating areas	
Working areas and stores screened from general view Public toilets Summary score for design and specification	
A Welcoming Place - overall score	#DIV/0!
Healthy, Safe and Secure Health and Well-being Any organised activities on site (see signs etc) e.g. sport, health walks Summary score for health and well-being	
Safety and Security Adequacy safety measures adjacent to areas of water (e.g. signs, lifebelts) Adequate lighting around the space, including through car park and routes where appropriate Apparent safety of site (use evidence of anti-social behaviour as a proxy) CCTV, if appropriate First aid and emergency equipment available and clearly signposted Sense of personal safety in the space Summary score for safety and security	
Control of Dogs Appropriate signage on the control of dogs Summary score for control of dogs	
Healthy, Safe and Secure - overall score	#DIV/0!
Healthy, Safe and Secure - overall score Well Maintained and Clean Litter and Waste Management Adequate number of litter bins for the space Adequate number of pooper bins for the space Freedom from litter, dog fouling, vandalism etc Grounds, buildings, equipment and features incl flower beds Well Maintained and Clean - overall score	#DIV/0!
Well Maintained and Clean Litter and Waste Management Adequate number of litter bins for the space Adequate number of pooper bins for the space Freedom from litter, dog fouling, vandalism etc Grounds, buildings, equipment and features incl flower beds	#DIV/0!
Well Maintained and Clean Litter and Waste Management Adequate number of litter bins for the space Adequate number of pooper bins for the space Freedom from litter, dog fouling, vandalism etc Grounds, buildings, equipment and features incl flower beds Well Maintained and Clean - overall score Conservation and Heritage Conservation and management of natural, landscape and built facilities	
Well Maintained and Clean Litter and Waste Management Adequate number of litter bins for the space Adequate number of pooper bins for the space Freedom from litter, dog fouling, vandalism etc Grounds, buildings, equipment and features incl flower beds Well Maintained and Clean - overall score Conservation and Heritage Conservation and Heritage Conservation and management of natural, landscape and built facilities Summary score for conservation and heritage Community Involvement Active Friends Group (see notice boards) Facilities and features which appeal to all sectors of the community Summary score for community involvement Marketing Appropriate programme of events in the space Attractive and well maintained site notice boards Information for users	
Well Maintained and Clean Litter and Waste Management Adequate number of litter bins for the space Adequate number of pooper bins for the space Freedom from litter, dog fouling, vandalism etc Grounds, buildings, equipment and features incl flower beds Well Maintained and Clean - overall score Conservation and Heritage Conservation and management of natural, landscape and built facilities Summary score for conservation and heritage Community Involvement Active Friends Group (see notice boards) Facilities and features which appeal to all sectors of the community Summary score for community involvement Marketing Appropriate programme of events in the space Attractive and well maintained site notice boards	

Children's Equipped Play Areas

Scoring

- 4: Space is fine as it is/high quality
- 3: Some improvements needed or average quality, mostly through better maintenance
- 2: Below average quality/some capital investment needed
- 1: Poor quality, major investment required
- 0: Facility or feature is missing, but needed
- x: Facility or feature is not needed in this space

Polygon ID

Access (enter Y for one only)

Public access - free Public access - admission or hire charge De facto public access Shared/dual use education site **Restricted access** No public access

Full range of play equipment includes:

balancing, climbing/agility, crawling,

jumping, rocking, rotating, sliding,

swinging, social play, skate parks etc

Rugby

Facilities on the site (NB site may have different age groups) (Y/N where appropriate) LEAP


Play facilities intended for younger children with either minimum of 5 different types of equipment or 1 multi item	
plus 3 others (Y/ N)	
Minimum area of 400 sq m	
Minimum of 10 m from activity zone to nearest property boundary	
NEAP	
Play facilities intended for older children with either at least 8 separate play items or 1 multi play plus other 6	
items (Y / N)	
Hard surface area of at least 465 sq m or skate park facility	
Shelter	
Minimum area of 1000 sq m	
Minimum of 30 m from activity zone to nearest property boundary	
Natural play	
Site has "natural" play provision as well as equipment	
Site is ONLY "natural" play	

Quality Audit

General characteristics

Appropriate signage (no dogs, contact details to report issues etc) Summary score for general characteristics

Pedestrian Accessibility



Accessibility for buggies and people with a disability Accessibility for maintenance equipment Entrances linked to well used pedestrian routes by hard surfaced path Well drained internal surfaces usable in wet weather Summary score for accessibility

ſ	
ſ	

Safety and Security

If enclosed site, minimum of 2 self-closing gates Condition of safety surfacing beneath all items of equipment Secure fencing if close to hazard such as road/car park Passive surveillance from neighbouring dwellings or well used public paths Summary score for safety and security

Condition of Play Equipment

Overall condition of equipment Summary score - condition of play equipment

Other Facilities

Seats for carers and parents	
Cycle racks	
Adequate litter bin provision	
Summary score - other facilities	

Management and Maintenance

Freedom from litter, vandalism, dog fouling, glass etc	
Condition of paths, litter bins, furniture etc	
Summary score - management and maintenance	

Overall Quality Rating	#DIV/0!

Teenage/Youth Provision

Scoring

4: Space is fine as it is/high quality

Definition: includes skate parks, outdoor basketball courts (open

- 3: Some improvements needed or average quality, mostly through better maintenan access), shelters, kick about areas
- 2: Below average quality/some capital investment needed
- 1: Poor quality, major investment required
- 0: Facility or feature is missing, but needed
- x: Facility or feature is not needed in this space

Polygon ID

Audit sheet number
Local authority area
Site name
Main access (street name)
Settlement
Planning area of the Vale
Owner(LA, Parish/Town Council, school or other)
Part of larger site? (Y = Yes, N = No)
Date of audit

1
Rugby

Access (enter Y for one only)

Public access - free Public access - admission or hire charge De facto public access Shared/dual use education site Restricted access No public access

Facilities on the site (Y where relevant)

Ball wall	
Basket ball courts	
Basketball goals	
Shelter(s)	
Skateboard area (eg ramps, half pipe)	
BMX circuit/track	
Aerial runway	
Other	

Quality Audit

General characteristics

Adequate distance to nearest dwelling window Appropriate, welcoming signage Details of where to get help in case of accidents Freedom from over-shadowing and/or leaf drop Summary score for general characteristics

Pedestrian Accessibility

Linked to, but set back from, well used pedestrian routes Well drained internal surfaces usable in wet weather Accessibility for people in wheelchairs

Accessibility for maintenance equipment Summary score for accessibility

Safety and Security

Appropriate surfaces Condition of surfaces Informal passive surveillance Street or other lighting Summary score for safety and security

Condition of facilities

General condition of facilities and surfaces including line markings if needed Condition of fencing where integral to facility Summary score - condition of facilities


Other Facilities

Seats (can be benches)	
Cycle racks	
Adequate litter bin provision	
Appropriate public art	
Summary score for other facilities	

Management and Maintenance

Freedom from litter, vandalism, glass, dog fouling etc Summary score for management and maintenance

Overall Quality Rating	#DIV/0!



Multi Use Games Areas (MUGA)

Scoring

4: Space is fine as it is/high quality
3: Some improvements needed or average quality, mostly through better maintenance
2: Below average quality/some capital investment needed
1: Poor quality, major investment required
0: Facility or feature is missing, but needed

x: Facility or feature is not needed in this space

Site Details

Polygon ID	
Audit sheet	
Local authority area	Rugby
Site name	
Main access (street name)	
Settlement	
Planning area	
Site owner (LA, Club - voluntary only, School, Commercial or Other)	
Date of audit	

Access (enter Y for one only)

Derelict and unused	
Open access, informal use	
Publicly accessible, available for hire	
Restricted to specific club	
Dual use school site	
School use only	

Signage

"No dogs" Interpretation/information at entrance Contact details provided Summary score for signage

1		
1		
1		
	1	

Netball

	Open Textured Porous Macadam (types 1 and 2) Tennis, netball	Polymeric (type 3) [plastics, rubbers and synthetic resins] Netball	Polymeric (types 4) [plastics, rubbers and synthetic resins] Football	Sand filled/ sand dressed artificial pitch Hockey, 5 a side	3G pitch football
er of courts) Tennis					

MUGA Main sport for this type of surface Total number of MUGAs of this type Total number of floodlit MUGAs of this type

Number of courts marked out (insert number of courts)

Definition: Multi sport court with markings for more than one sport. Fences minimum of 3 m high. May be open access (infomal) or controlled e.g. on school or leisure centre site

Hockey					
Basketball					
5-a-side football					
Rugby					
Meets minimum recommended dimensions 37 x 18.5 m					
Length (Y/N)					
Width (Y/N)					
Fence higher than 3+m (Y/N)					
Condition of playing surface including line markings					
Condition of surround netting					
Condition of entrance gate(s)					
Condition of rebound boards					
Condiion of goals (if not recessed, score 2 at most)					
Floodlighting					
Freedom from litter, glass and dog fouling inside courts					
Freedom from litter, glass and dog fouling outside of courts					
Wind break/shelter planting for pitches					
Adequate safe car parking					
Summary quality score	#DIV/0!	#DIV/0!	#DIV/0!	#DIV/0!	#DIV/0!

Changing

Changing provided (Y/N) Changing as separate building (Y/N) If separate, quality of pavilion/changing

Allotments and Community Gardens: Quality and Value Audit

Scoring

- 4: Space is fine as it is/high quality
- 3: Some improvements needed or average quality, mostly through better maintenance
- 2: Below average quality/some capital investment needed
- 1: Poor quality, major investment required
- 0: Facility or feature is missing, but needed
- x: Facility or feature is not needed in this space

Polygon ID

Audit sheet number Council area Site name Main access from (name of street) Settlement Area of the District Site area (from GIS) Owner (LA, Parish/Town Council, Association) Date of audit Number of plots on the site Percentage of plots apparently vacant (best estimate)

General characteristics

Signage (eg details of ownership) Informal surveillance from neighbouring properties Condition of boundary fencing/walls Hedgerows (where present) dense and bushy Summary score for general characteristics

Accessibility

Adequate parking close to the site (can be on-street) Accessible from the adjacent street/parking in a wheelchair Wide access routes within the site Well-drained, surfaced paths suitable for wheelchairs General accessibility for people in wheelchairs *Summary score for accessibility*

Facilities

Water supply arrangements (tap within 50 m of each plot; rainwater storage) Communal storage facilities Trading shed Arrangements for composting Toilets (on site or neraby) Summary score for facilities

Overall quality rating	#DIV/0!

Rugby
0%

Contribution to Local Amenity

Contribution to appearance of the neighbourhood Relationship to adjacent or linked spaces Value as a visual screen or buffer Value as a noise buffer Relationship to adjacent buildings Summary score for amenity value

Contribution to Recreation and Well-being

Value of informal recreation opportunities provided by the site Gerneral attractiveness of site to potential plot-holders Summary score for recreational value

Overall value rating	#VALUE!

Allotments					
Word (Desiste		Current adopted	Population	Current provision	•
Ward/Parish	Area (ha)	standard	2011/2012	per 1000	Deficit in ha
Admirals and Cawston Ward		0.65	7846	0.00	-5.10
Benn Ward		0.65	8203		-5.33
Bilton Ward	5.95		6196	0.96	1.92
Coton and Boughton Ward		0.65	6503		-4.23
Eastlands Ward	5.78		7982	0.72	0.59
Hillmorton Ward	2.50	0.65	5289	0.00	-3.44
New Bilton Ward	3.58		8298	0.43	-1.81
Newbold and Brownsover Ward	1.82		7594	0.24	-3.12
Paddox Ward	3.53		6892	0.51	-0.95
Rokeby and Overslade Ward		0.65	7831	0.00	-5.09
Ansty CP	0.41	0.8	328		0.15
Binley Woods CP	0.91	0.8	2,665	0.34	-1.22
Birdingbury CP	0.40		324	1.23	0.14
Bourton and Draycote CP		0.8	267	0.00	-0.21
Brandon and Bretford CP		0.8	630	0.00	-0.50
Brinklow CP	1.18		1,144	1.03	0.26
Burton Hastings CP		0.8	241	0.00	-0.19
Church Lawford CP	0.08		335	0.24	-0.19
Churchover CP	0.08		339		-0.19
Clifton upon Dunsmore CP	1.59		1,374		0.49
Combe Fields CP		0.8	115	0.00	-0.09
Copston Magna CP	4.54	0.8	24	0.00	-0.02
Dunchurch CP	1.51	0.8	3,069	0.49	-0.95
Easenhall CP		0.8	377	0.00	-0.30
Frankton CP		0.8			-0.26
Grandborough CP		0.8	420 452	0.00	-0.34
Harborough Magna CP King's Newnham CP		0.8	452		-0.36
Leamington Hastings CP		0.8	48	0.00	-0.04 -0.35
Little Lawford CP		0.8	439	0.00	-0.03
Long Lawford CP	2.81	0.8	3,173		0.03
Marton CP	2.01	0.8	490		-0.39
Monks Kirby CP	0.07	0.8	490	0.00	-0.28
Newton and Biggin CP	0.07	0.8	437	2.19	0.58
Pailton CP	0.91			1.09	0.58
Princethorpe CP	0.38		401	1.09	0.15
Ryton-on-Dunsmore CP	0.48	0.8	1,813	0.19	-1.11
Shilton CP	0.34	0.8	887	0.19	-0.71
Stretton Baskerville CP		0.8	24	0.00	-0.02
Stretton-on-Dunsmore CP	1.00		1,159	0.00	0.02
Stretton under Fosse CP	1.00	0.8	213	0.80	-0.17
Thurlaston CP		0.8	331	0.00	-0.17
Wibtoft CP		0.8	53	0.00	-0.20
Willey CP	0.11	0.8	85	1.29	0.04
Willoughby CP	0.11	0.8	458	0.00	-0.37
Withybrook CP	0.02		289	0.00	-0.37
Wolfhampcote CP	0.02	0.8	267	2.13	0.36
Wolston CP	4.69		2,577	1.82	2.63
Wolvey CP	0.24		1,832	0.13	-1.23
	38.62		101,010		1.20

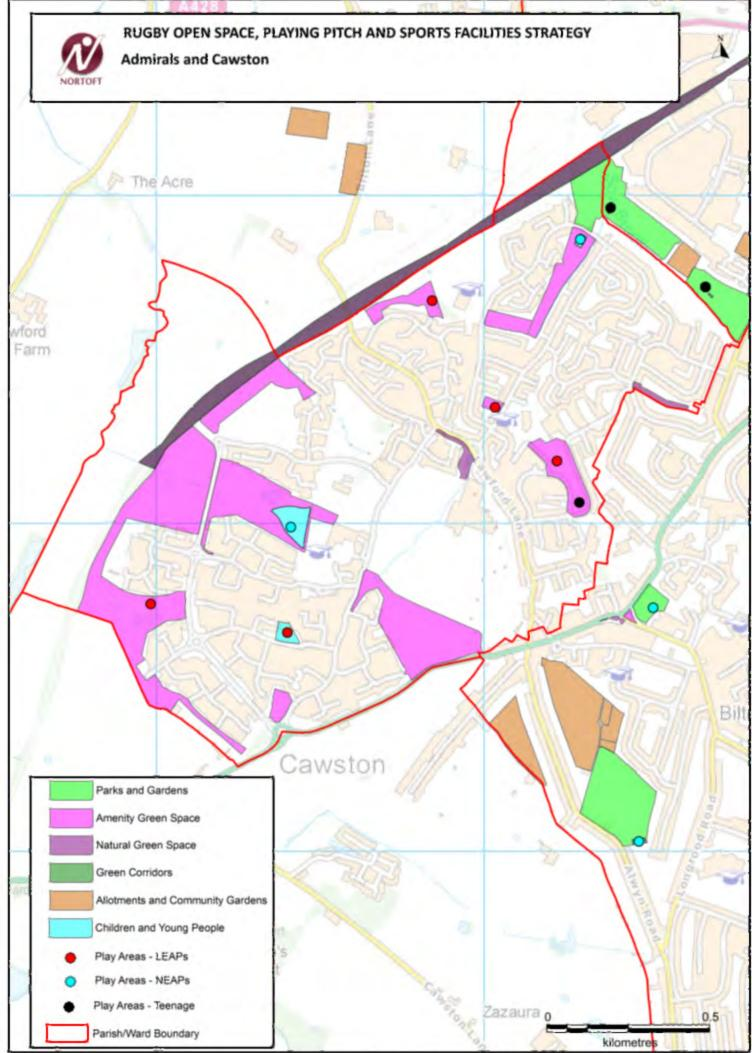
Amenity Green Space					
Ward/Parish	Area (ha)	Current adopted standard	Population 2011/2012	Current provision per 1000	Surplus/ Deficit in ha
Admirals and Cawston Ward	29.37	1.1	, 7846	3.74	
Benn Ward	1.01		8203	0.12	-8.01
Bilton Ward	3.79		6196	0.12	-3.03
Coton and Boughton Ward	16.6		6503	2.55	9.45
Eastlands Ward	4.69		7982	0.59	
Hillmorton Ward	4.82		5289	0.95	-4.05
New Bilton Ward	4.63		8298	0.51	
Newbold and Brownsover Ward	20.39		7594	2.69	12.04
Paddox Ward	1.1		6892	0.16	-6.48
Rokeby and Overslade Ward	19.92		7831	2.54	11.31
Ansty CP	0.96		328	2.93	0.80
Binley Woods CP	2.82		2,665	1.06	1.49
Birdingbury CP	0.74		324	2.28	0.58
Bourton and Draycote CP	0.74	0.5	267	0.00	-0.13
Brandon and Bretford CP	1.60		630	2.54	1.29
Brinklow CP	0.48		1,144	0.42	-0.09
Burton Hastings CP	0.40	0.5	241	0.00	-0.12
Church Lawford CP	0.31	0.5	335	0.93	0.12
Churchover CP	0.01	0.5	339	0.00	
Clifton upon Dunsmore CP	12.02		1,374	8.75	11.33
Combe Fields CP	12.02	0.5	115	0.00	-0.06
Copston Magna CP		0.5	24	0.00	
Dunchurch CP	1.64	0.5	3,069	0.53	0.11
Easenhall CP	0.08			0.21	
Frankton CP	0.08		327	0.24	
Grandborough CP		0.5	420	0.00	
Harborough Magna CP		0.5	452	0.00	-0.23
King's Newnham CP		0.5	48	0.00	
Leamington Hastings CP	0.77	0.5	439	1.75	0.55
Little Lawford CP		0.5	42	0.00	-0.02
Long Lawford CP	3.92	0.5	3,173	1.24	2.33
Marton CP		0.5	490	0.00	-0.25
Monks Kirby CP	0.58	0.5	437	1.33	0.36
Newton and Biggin CP		0.5	415	0.00	-0.21
Pailton CP	0.23	0.5	512	0.45	-0.03
Princethorpe CP		0.5	401	0.00	-0.20
Ryton-on-Dunsmore CP	0.62	0.5	1,813	0.34	-0.29
Shilton CP		0.5	887	0.00	-0.44
Stretton Baskerville CP		0.5	24	0.00	-0.01
Stretton-on-Dunsmore CP	1.98	0.5	1,159	1.71	1.40
Stretton under Fosse CP		0.5	213	0.00	-0.11
Thurlaston CP		0.5	331	0.00	-0.17
Wibtoft CP		0.5	53	0.00	-0.03
Willey CP		0.5	85	0.00	-0.04
Willoughby CP	0.39	0.5	458	0.85	0.16
Withybrook CP	0.19	0.5	289	0.66	0.05
Wolfhampcote CP	0.38	0.5	267	1.42	0.25
Wolston CP	2.48	0.5	2,577	0.96	1.19
Wolvey CP	2.50	0.5	1,832	1.36	1.58
Total	141.09		101,010	1.40	

Parks and Gardens					
Ward/Parish		Proposed standard at 1ha for rural	Population 2011/2012	Current provision per 1000	Surplus/ Deficit in ha
-			-	•	
Admirals and Cawston Ward	0.59		7846		
Benn Ward	5.07		8203		-7.23
Bilton Ward	5.08		6196		-4.21
Coton and Boughton Ward	14.05	1.5	6503		
Eastlands Ward	14.05		7982	1.76	
Hillmorton Ward New Bilton Ward	4.28		5289 8298		-3.65
New Bilton ward	2.82		7594		-4.63 -8.57
Paddox Ward	13.91		6892	2.02	
Rokeby and Overslade Ward	15.91	1.5	7831	0.00	3.57 -11.75
Ansty CP			328		
		1			
Binley Woods CP		1	2,665	0.00	
Birdingbury CP		1	324 267	0.00	-0.32 -0.27
Bourton and Draycote CP Brandon and Bretford CP		1			
Brandon and Brettord CP Brinklow CP	1.96	1	630	0.00	-0.63
Burton Hastings CP	1.96	1 1	<u>1,144</u> 241	0.00	0.82 -0.24
Church Lawford CP		1	335	0.00	-0.24
Churchover CP		1	339		-0.34
Clifton upon Dunsmore CP	2.67	1	1,374		1.30
Combe Fields CP	198.35		1,374	1724.78	1.30
Copston Magna CP	190.55	1	24		
Dunchurch CP	2.73		3,069		-0.02
Easenhall CP	2.75	1	3,005		
Frankton CP		1	327	0.00	
Grandborough CP		1	420		
Harborough Magna CP		1	452	0.00	
King's Newnham CP		1	48	0.00	
Leamington Hastings CP		1	439		
Little Lawford CP		1	42	0.00	-0.04
Long Lawford CP	2.13		3,173		-1.04
Marton CP	1.80		490	3.67	1.31
Monks Kirby CP		1	437	0.00	-0.44
Newton and Biggin CP		1	415	0.00	-0.42
Pailton CP		1	512	0.00	-0.51
Princethorpe CP		1	401	0.00	-0.40
Ryton-on-Dunsmore CP	24.34	1	1,813	13.43	22.53
Shilton CP	2.48	1	887	2.80	1.59
Stretton Baskerville CP		1	24	0.00	-0.02
Stretton-on-Dunsmore CP	1.35	1	1,159	1.16	0.19
Stretton under Fosse CP		1	213	0.00	-0.21
Thurlaston CP		1	331	0.00	-0.33
Wibtoft CP		1	53	0.00	-0.05
Willey CP		1	85	0.00	-0.09
Willoughby CP		1	458	0.00	-0.46
Withybrook CP		1	289	0.00	-0.29
Wolfhampcote CP		1	267	0.00	-0.27
Wolston CP	5.98	1	2,577	2.32	3.40
Wolvey CP		1	1,832	0.00	-1.83
Total	297.41		101,010	2.94	

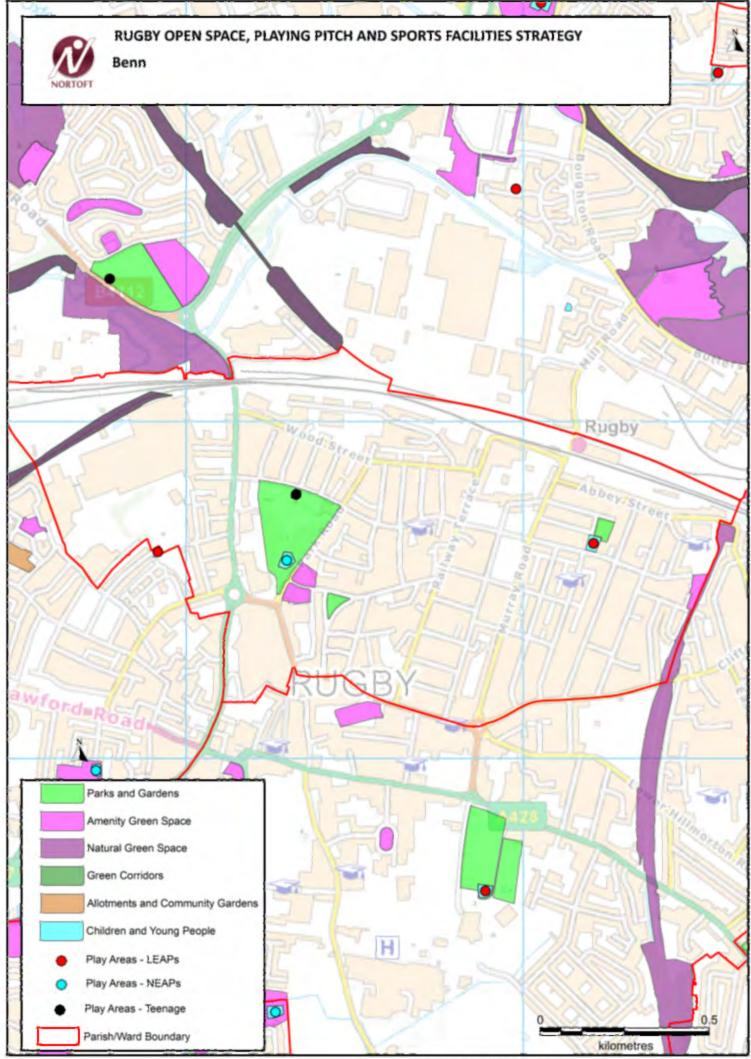
Children's Play and Teenage Facilities								
Ward/Parish	LEAP	NEAP	Teenage Facility					
Admirals and Cawston Ward	7	2	4					
Benn Ward	2	1	1					
Bilton Ward	4	1	1					
Coton and Boughton Ward	4	1	1					
Eastlands Ward	4	1	1					
Hillmorton Ward	3	1	1					
New Bilton Ward	4	1	3					
Newbold and Brownsover Ward	6	1	4					
Paddox Ward	3	1	1					
Rokeby and Overslade Ward	3	1	2					
Ansty CP	1	0	0					
Binley Woods CP	2	0	1					
Birdingbury CP	1	1	1					
Bourton and Draycote CP	0	0	0					
Brandon and Bretford CP	0	0	0					
Brinklow CP	1	0	1					
Burton Hastings CP	0	0	0					
Church Lawford CP	0	0	0					
Churchover CP	0	0	0					
Clifton upon Dunsmore CP	2	1	1					
Combe Fields CP	0	0	0					
Copston Magna CP	0	0	0					
Dunchurch CP	2	0	0					
Easenhall CP	0	0	0					
Frankton CP	0	0	0					
Grandborough CP	0	0	0					
Harborough Magna CP	1	0	0					
King's Newnham CP	0	0	0					
Leamington Hastings CP	0	0	0					
Little Lawford CP	0	0	2					
Long Lawford CP	4	2	0					
Marton CP	1	0	0					
Monks Kirby CP	1	0	0					
Newton and Biggin CP	0	0	0					
Pailton CP	1	0	0					
Princethorpe CP	1	0	0					
Ryton-on-Dunsmore CP	2	0	1					
Shilton CP	2	0	0					
Stretton Baskerville CP	0	0	0					
Stretton-on-Dunsmore CP	2	0	0					
Stretton under Fosse CP	0	0	0					
Thurlaston CP	1	0	0					
Wibtoft CP	0	0	0					
Willey CP	0	0	0					
Willoughby CP	1	0	0					
Withybrook CP	1	0	0					
Wolfhampcote CP	0	0	0					
Wolston CP	3	0	1					
Wolvey CP	1	1	1					

Natural and Semi Natural Green Space								
Ward/Parish		Current adopted standard	Population 2011/2012	per 1000	Surplus/ Deficit in ha			
Admirals and Cawston Ward	4.53	2.5	7846	0.58	-15.09			
Benn Ward	1.11	2.5	8203	0.14	-19.40			
Bilton Ward	6.85	2.5	6196	1.11	-8.64			
Coton and Boughton Ward	31.39	2.5	6503	4.83	15.13			
Eastlands Ward	21.02		7982					
Hillmorton Ward	1.77	2.5	5289	0.33	-11.45			
New Bilton Ward	4.19		8298					
Newbold and Brownsover Ward	49.02		7594					
Paddox Ward	60.67		6892	8.80				
Rokeby and Overslade Ward		2.5	7831	0.00				
Rugby Town Totals	180.55	2.5	72634	2.49	-1.04			
Ansty CP		2.5	328					
Binley Woods CP	53.78		2,665	20.18				
Birdingbury CP		2.5	324					
Bourton and Draycote CP	49.28	2.5	267	184.57	48.61			
Brandon and Bretford CP	146.41	2.5	630	232.40	144.84			
Brinklow CP	3.74	2.5	1,144	3.27	0.88			
Burton Hastings CP		2.5	241	0.00	-0.60			
Church Lawford CP		2.5	335	0.00	-0.84			
Churchover CP		2.5	339	0.00	-0.85			
Clifton upon Dunsmore CP	0.75	2.5	1,374	0.55	-2.69			
Combe Fields CP		2.5	115	0.00	-0.29			
Copston Magna CP		2.5	24	0.00	-0.06			
Dunchurch CP	18.03	2.5	3,069	5.87	10.36			
Easenhall CP		2.5	377					
Frankton CP	22.10	2.5	327	67.58	21.28			
Grandborough CP		2.5	420	0.00	-1.05			
Harborough Magna CP		2.5	452	0.00	-1.13			
King's Newnham CP		2.5	48	0.00	-0.12			
Leamington Hastings CP		2.5	439	0.00				
Little Lawford CP		2.5	42	0.00	-0.11			
Long Lawford CP	2.66		3,173					
Marton CP		2.5	490					
Monks Kirby CP		2.5	437	0.00				
Newton and Biggin CP	7.68		415					
Pailton CP		2.5	512	0.00				
Princethorpe CP	3.85		401	9.60				
Ryton-on-Dunsmore CP	32.07		1,813					
Shilton CP		2.5	887	0.00				
Stretton Baskerville CP		2.5	24					
Stretton-on-Dunsmore CP		2.5	1,159					
Stretton under Fosse CP		2.5	213	0.00				
Thurlaston CP	185.55		331	560.57				
Wibtoft CP		2.5	53	0.00				
Willey CP		2.5	85					
Willoughby CP	0.09		458					
Withybrook CP		2.5	289	0.00				
Wolfhampcote CP	0.21		267	0.79				
Wolston CP	5.76		2,577					
Wolvey CP	1.38		1,832					
Rural Parish Totals	533.34	2.5	28,376	18.80	462.40			

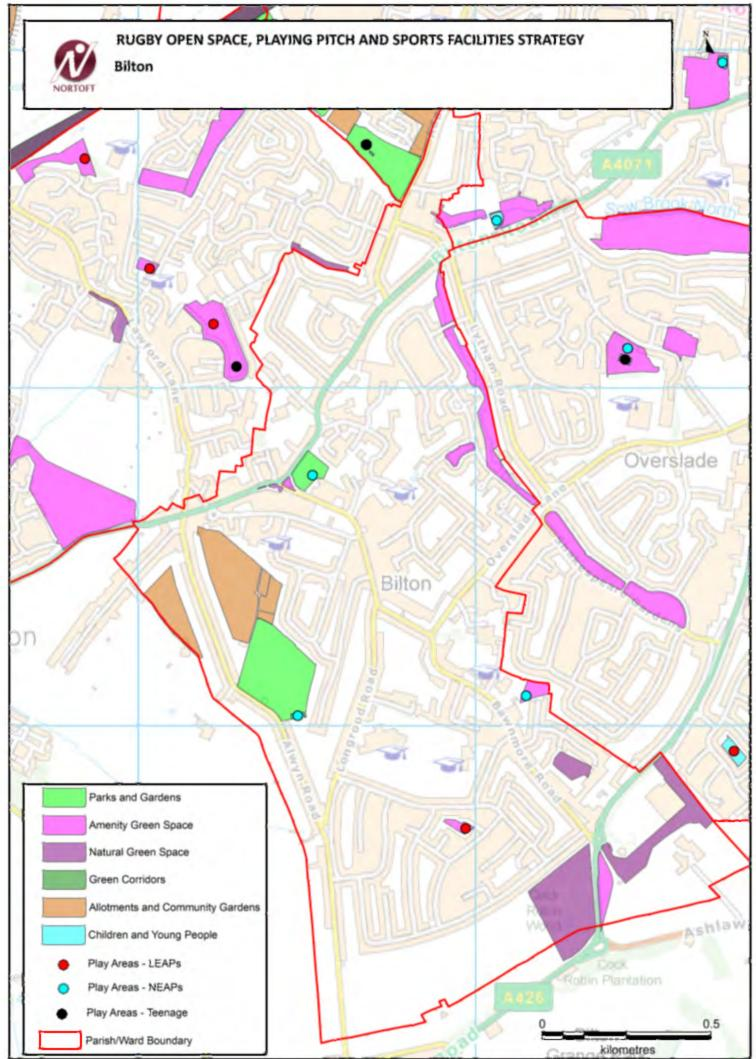
APPENDIX 3: Open space maps



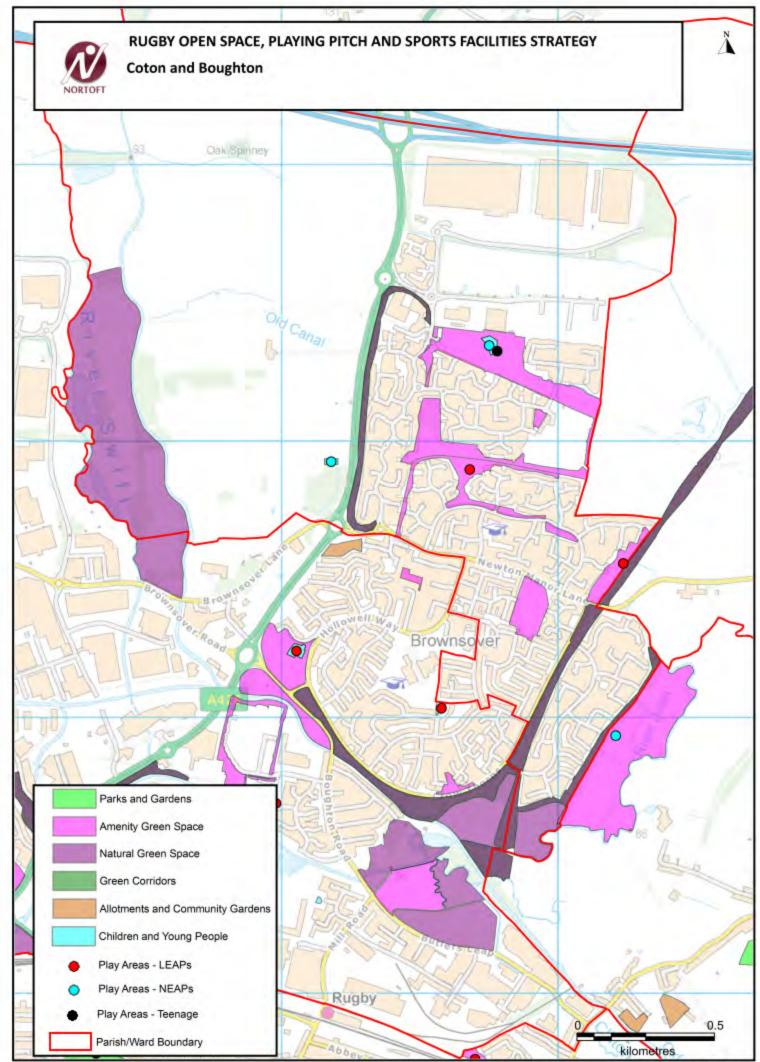
Contains Ordnance Survey data © Crown copyright and database right. 2015



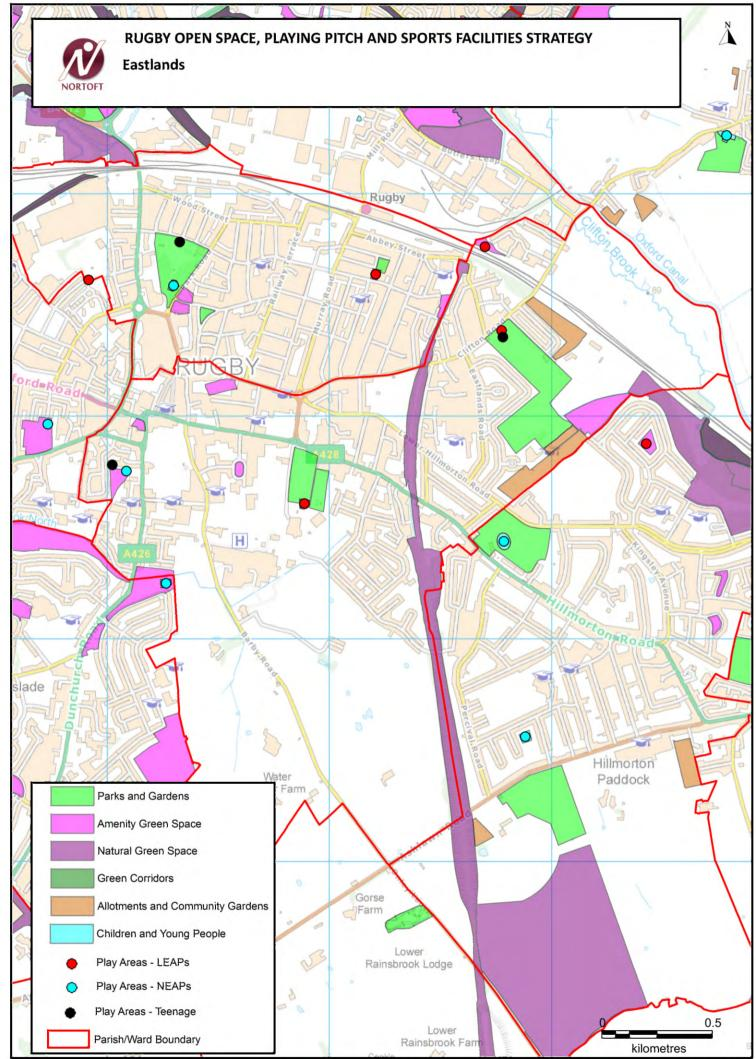
Contains Ordnance Survey data © Crown copyright and database right. 2015



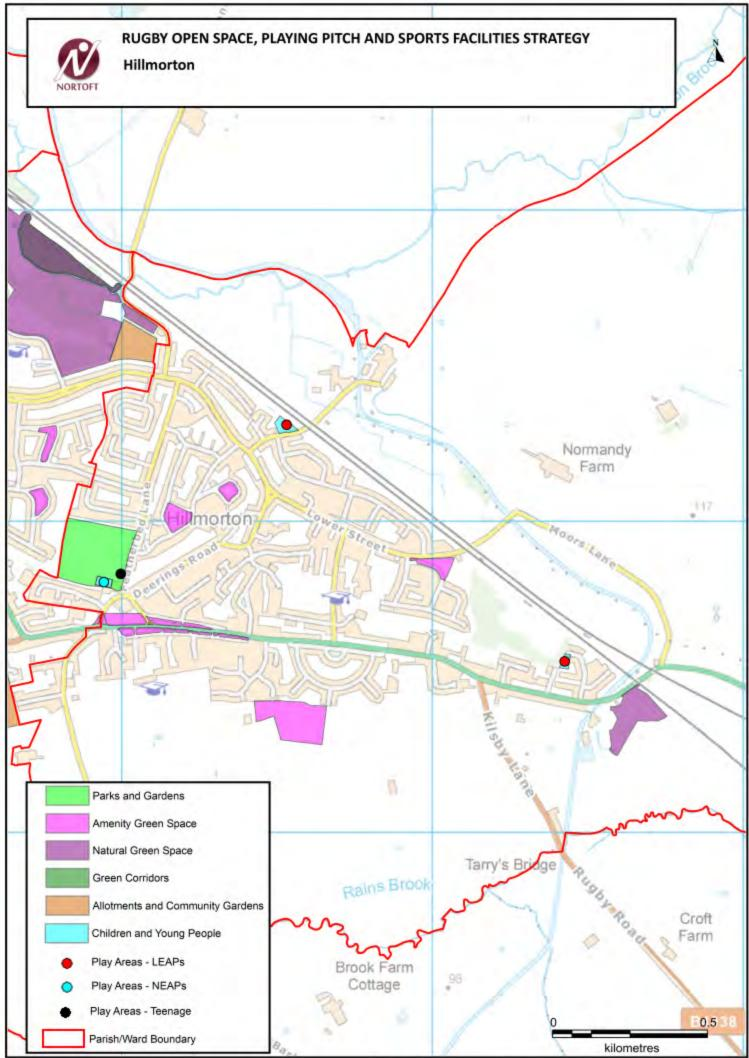
Contains Ordnance Survey data © Crown copyright and database right. 2015



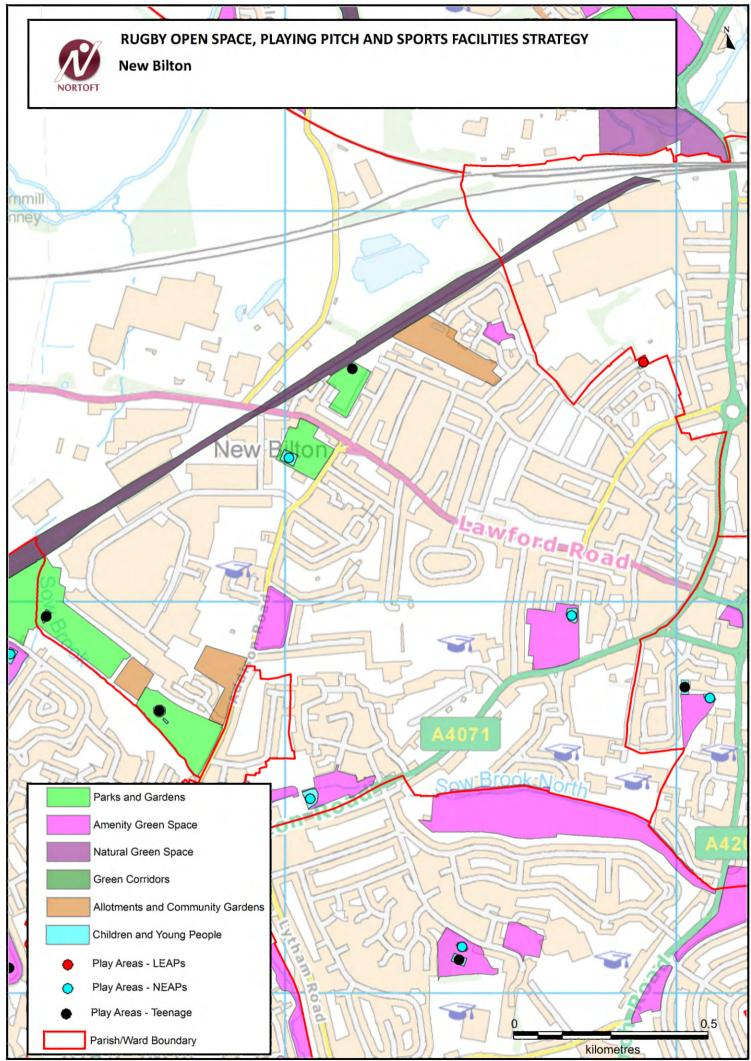
Contains Ordnance Survey data © Crown copyright and database right. 2015



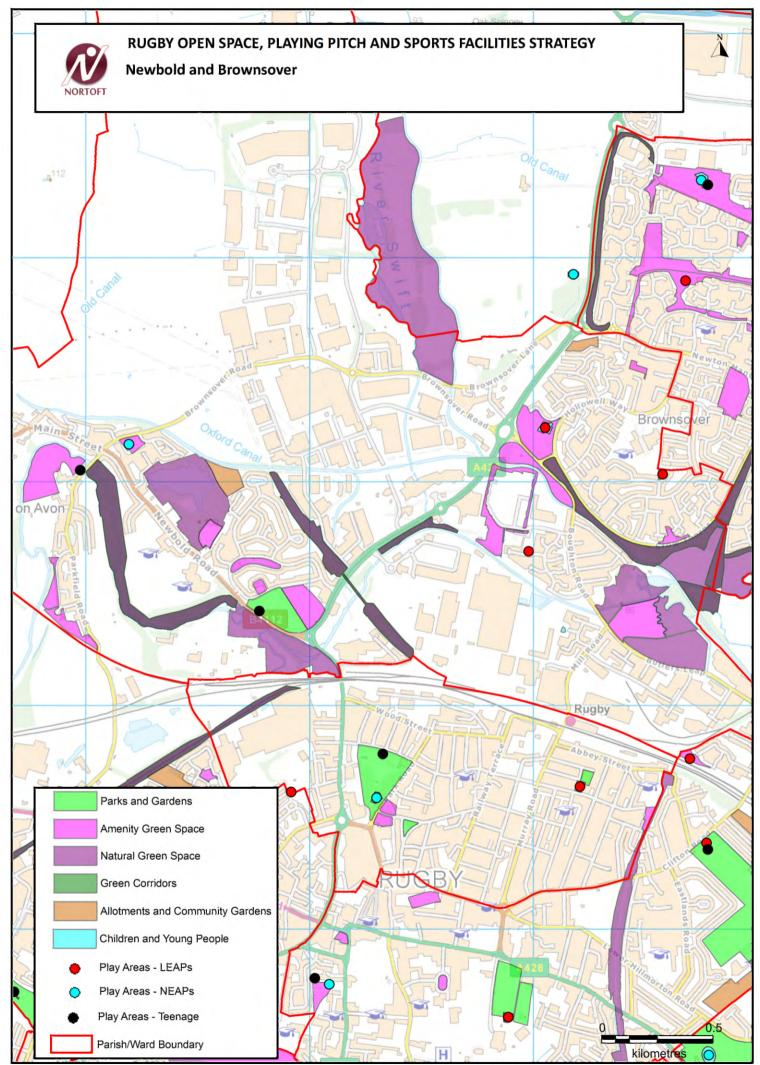
Contains Ordnance Survey data © Crown copyright and database right. 2015



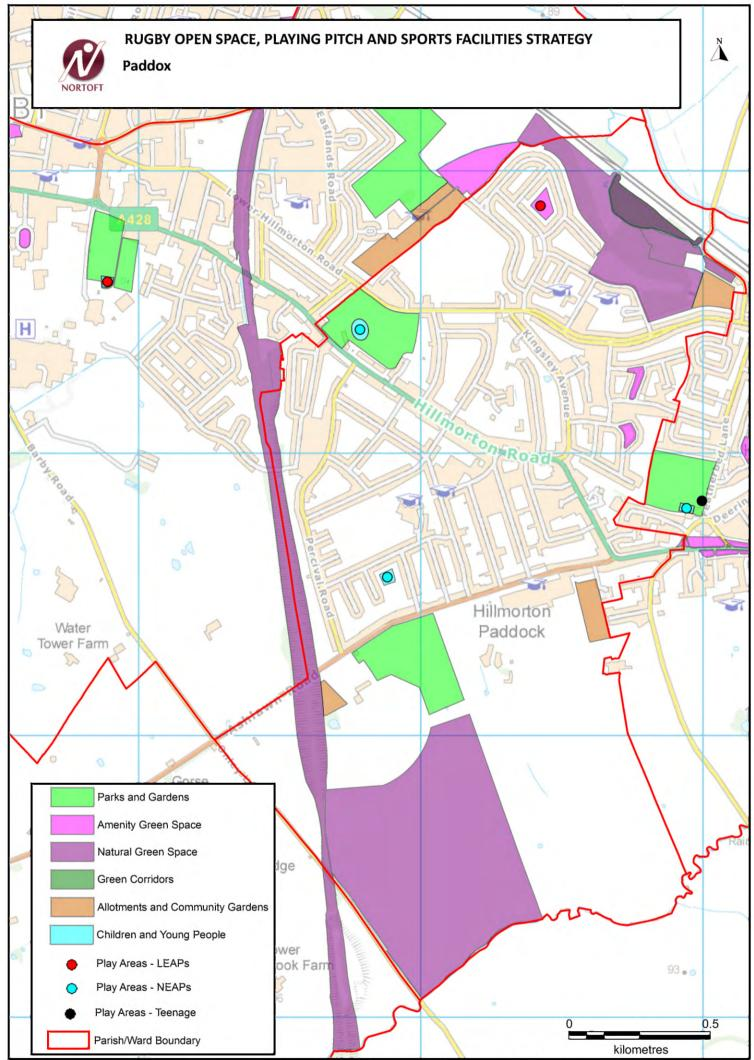
Contains Ordnance Survey data © Crown copyright and database right. 2015



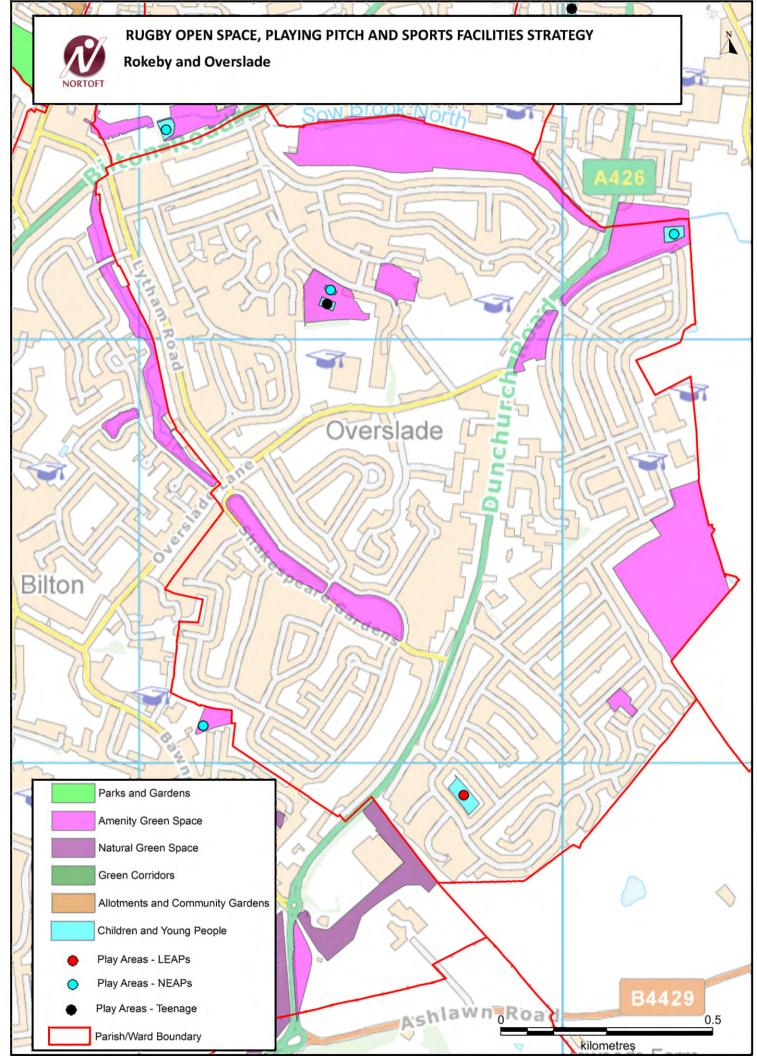
Contains Ordnance Survey data © Crown copyright and database right. 2015



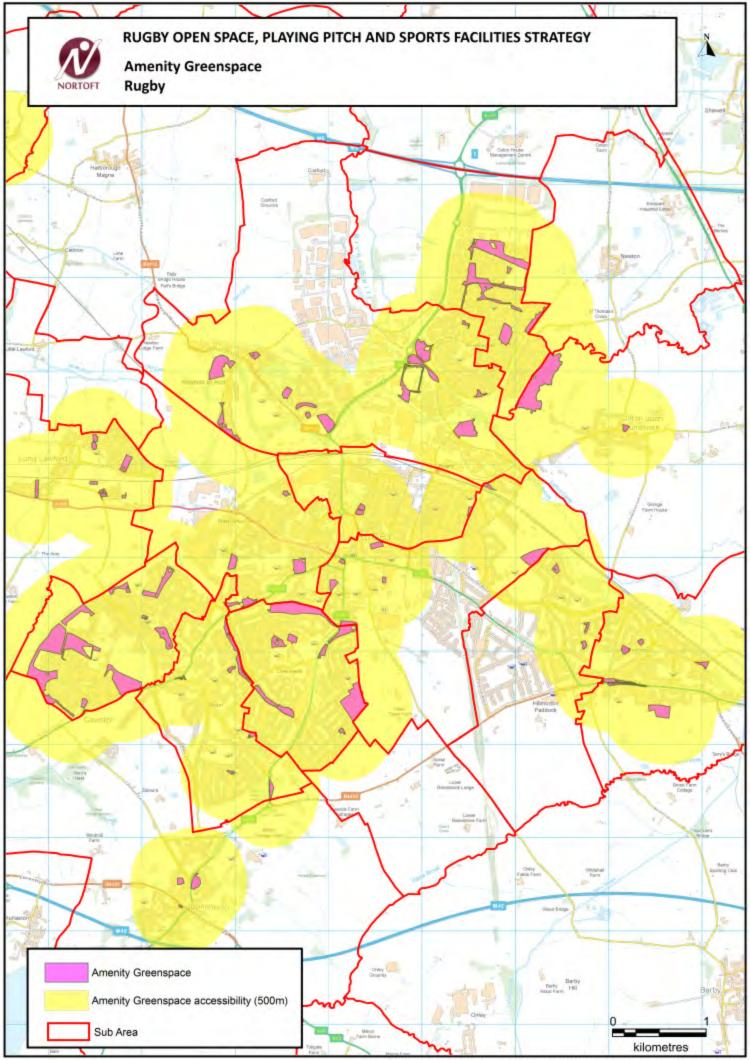
Contains Ordnance Survey data © Crown copyright and database right. 2015



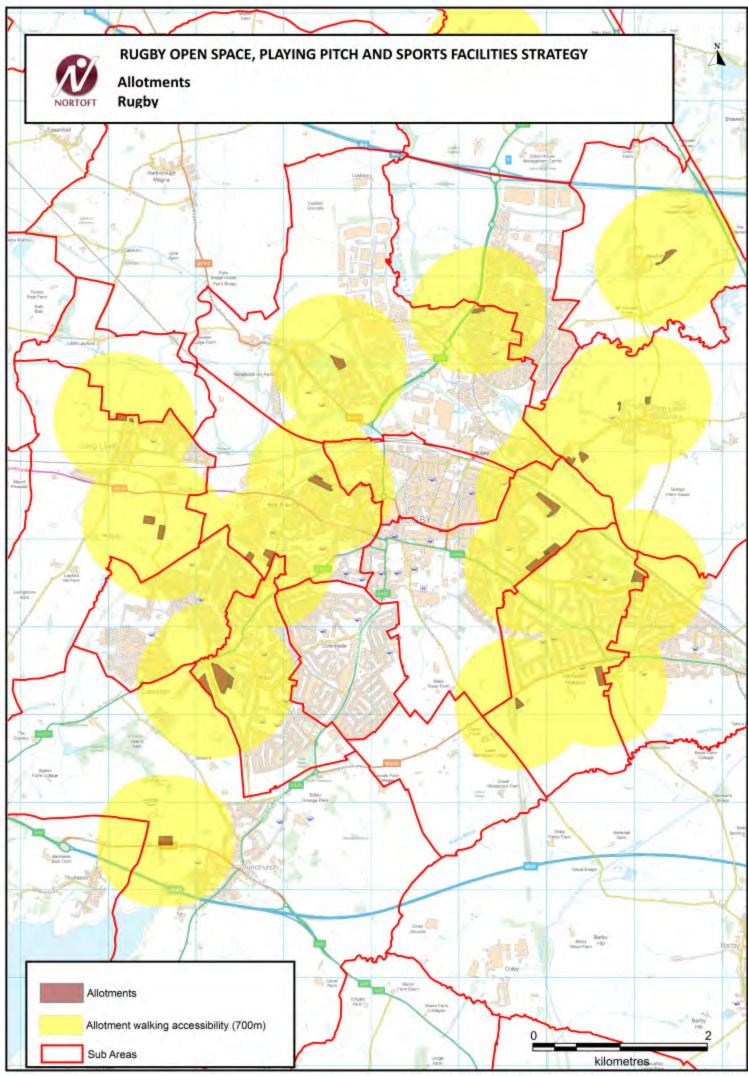
Contains Ordnance Survey data © Crown copyright and database right. 2015



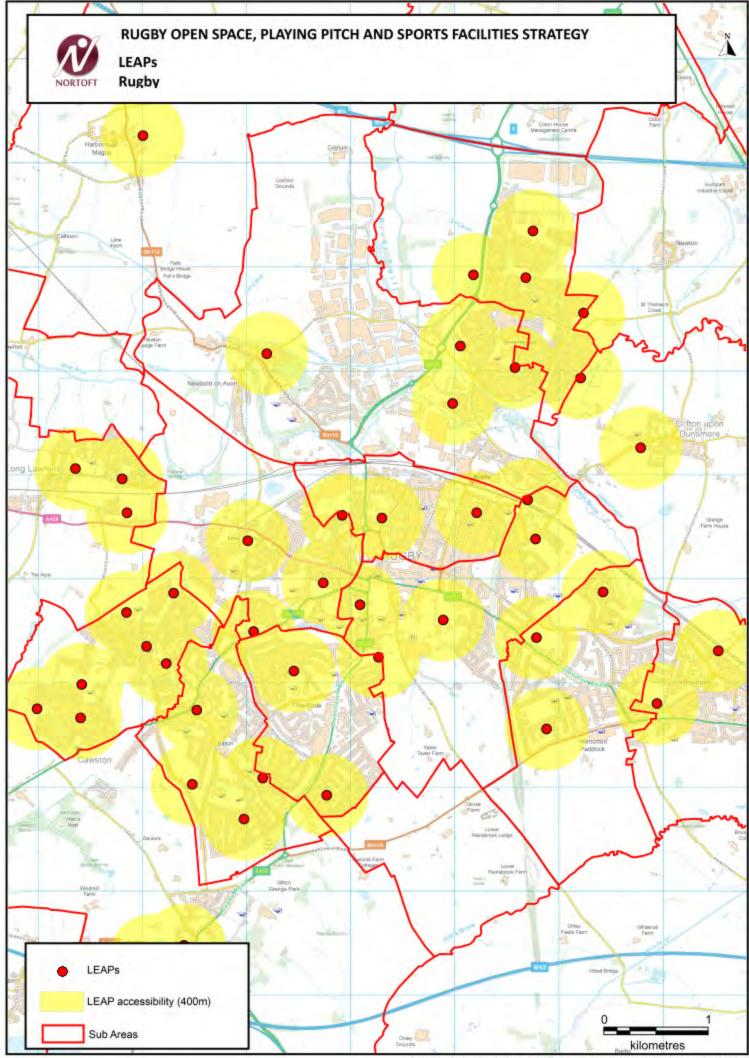
Contains Ordnance Survey data © Crown copyright and database right. 2015



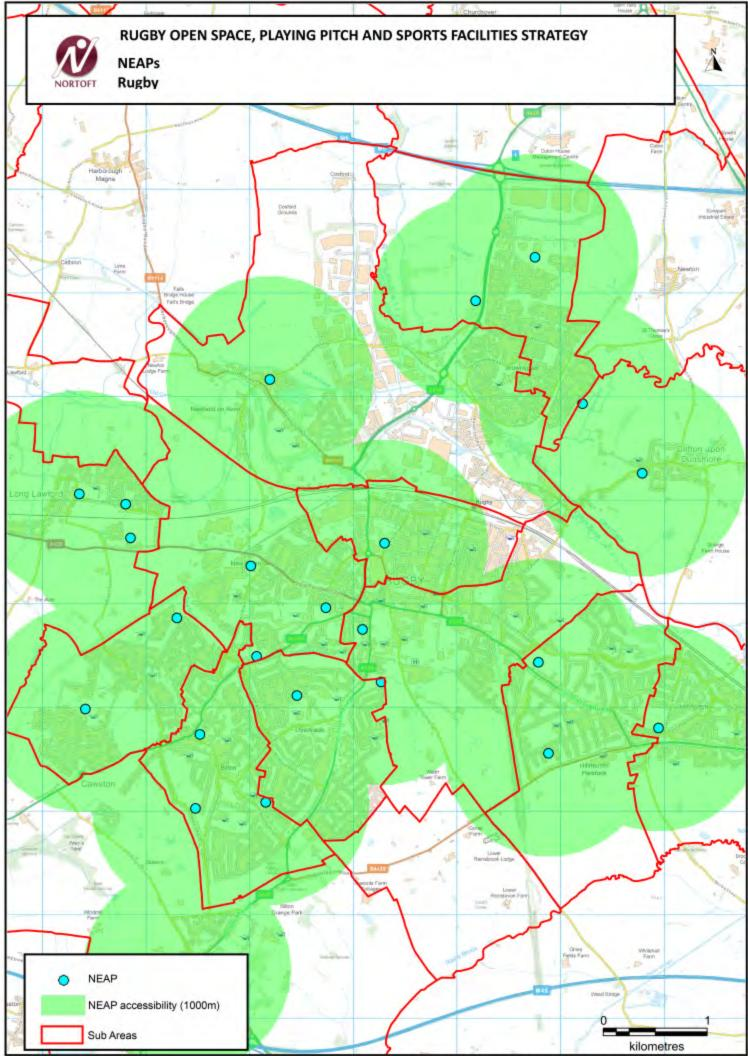
Contains Ordnance Survey data © Crown copyright and database right. 2015



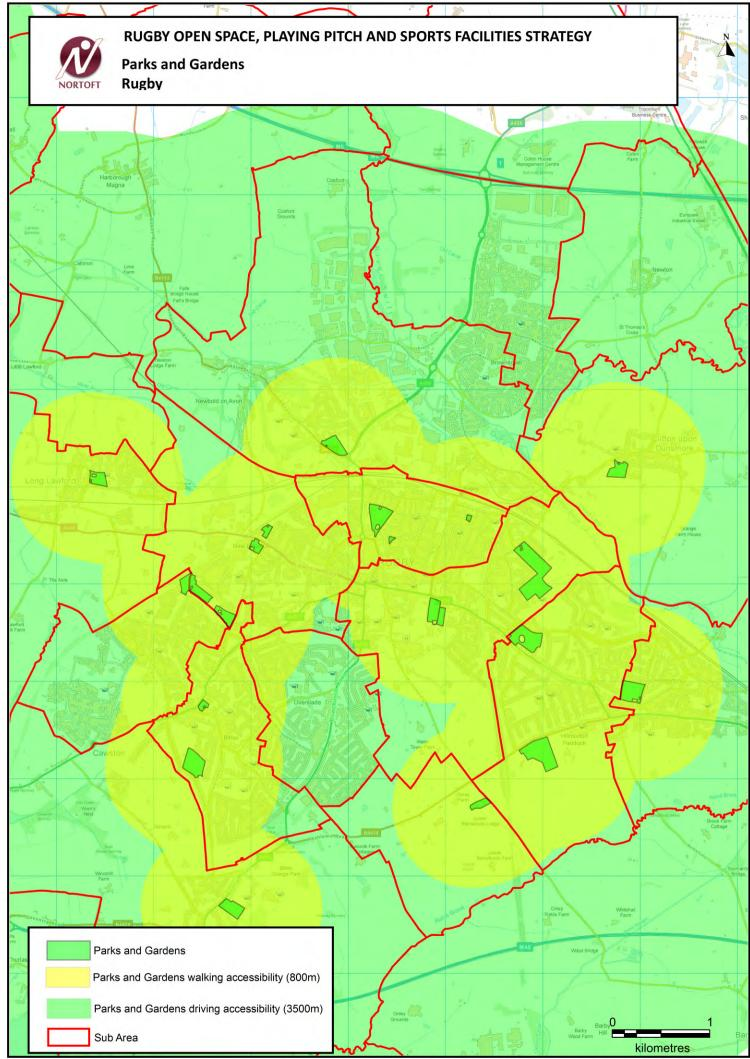
Contains Ordnance Survey data © Crown copyright and database right. 2015



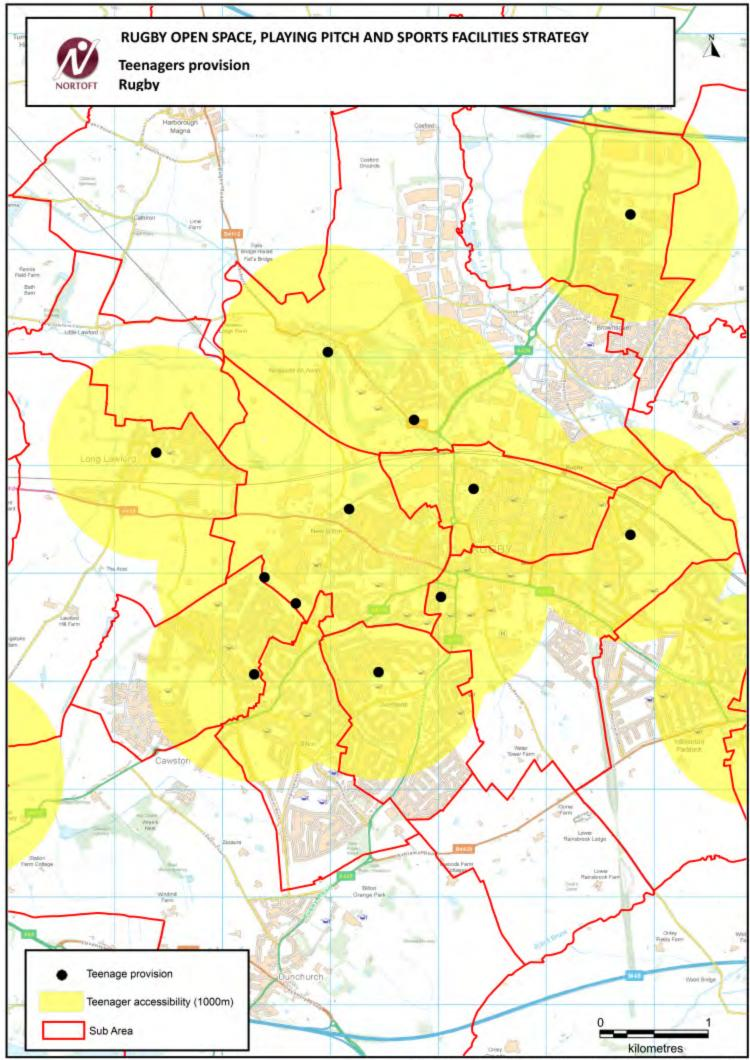
Contains Ordnance Survey data © Crown copyright and database right. 2015



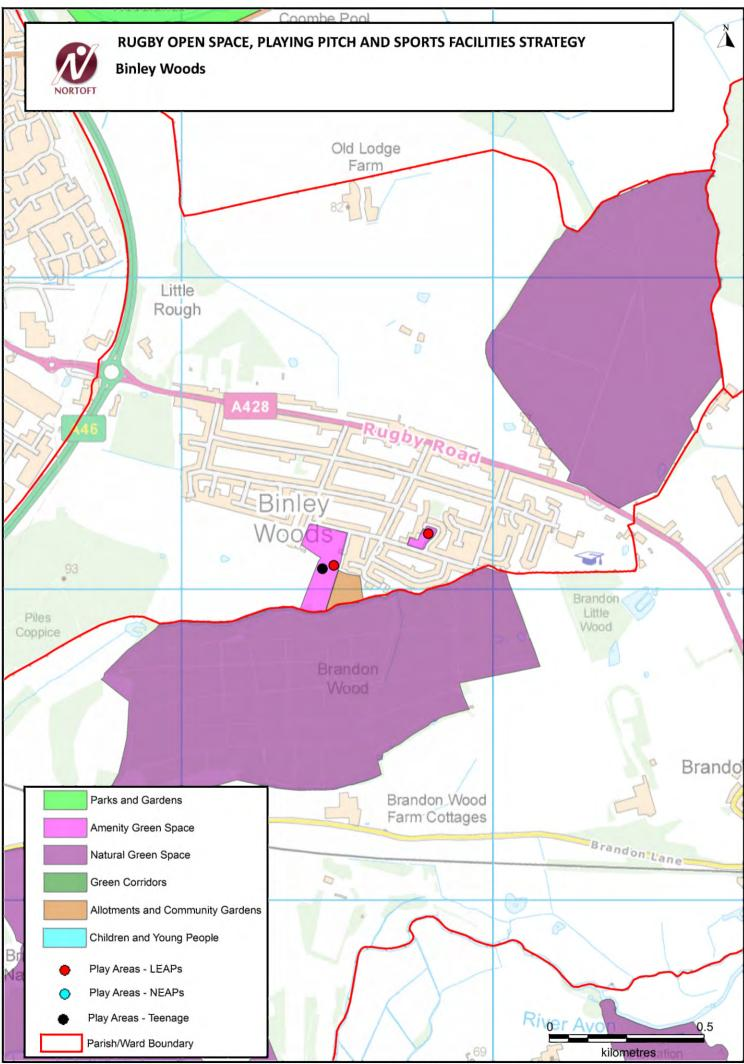
Contains Ordnance Survey data © Crown copyright and database right. 2015



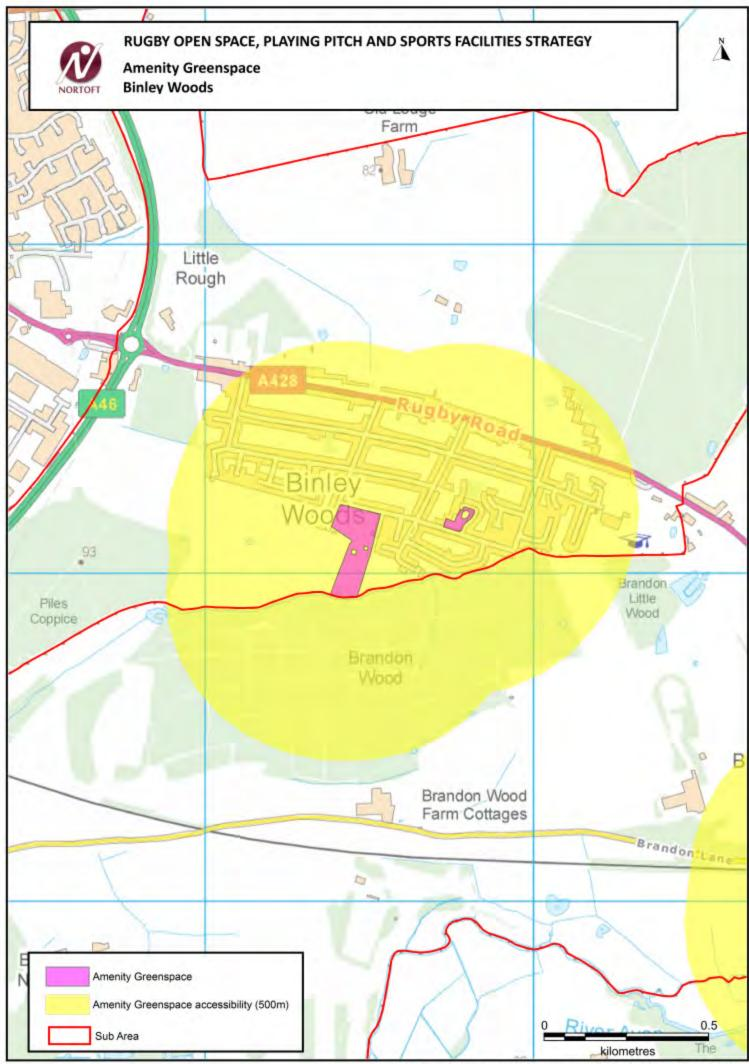
Contains Ordnance Survey data © Crown copyright and database right. 2015



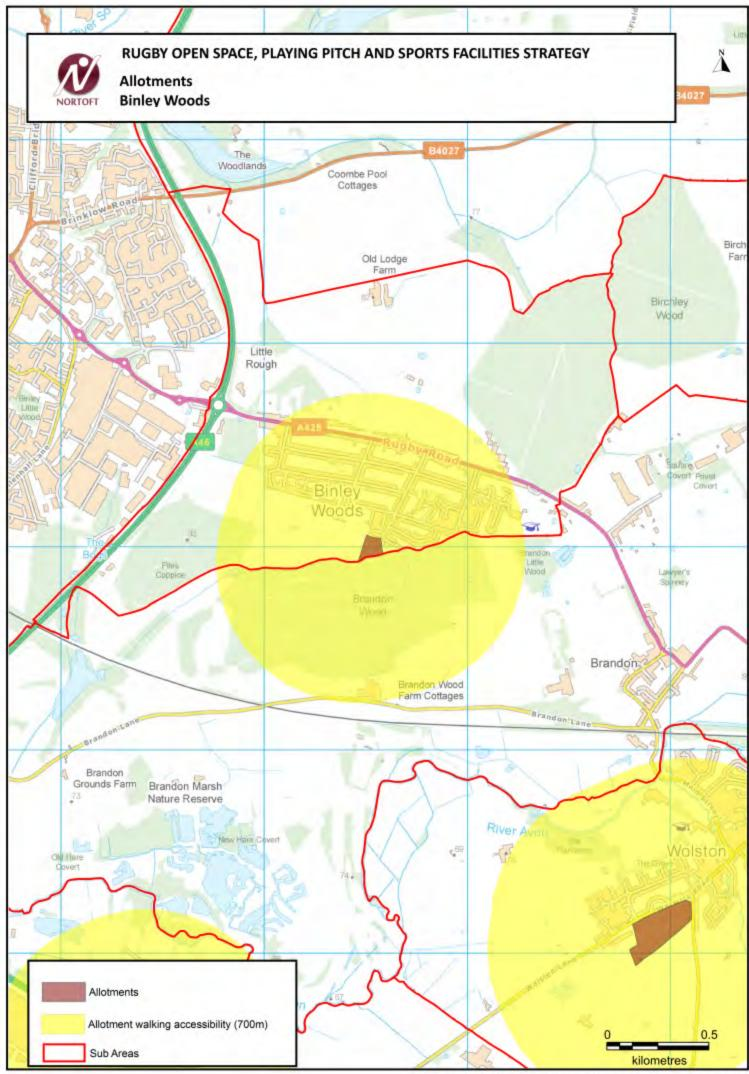
Contains Ordnance Survey data © Crown copyright and database right. 2015



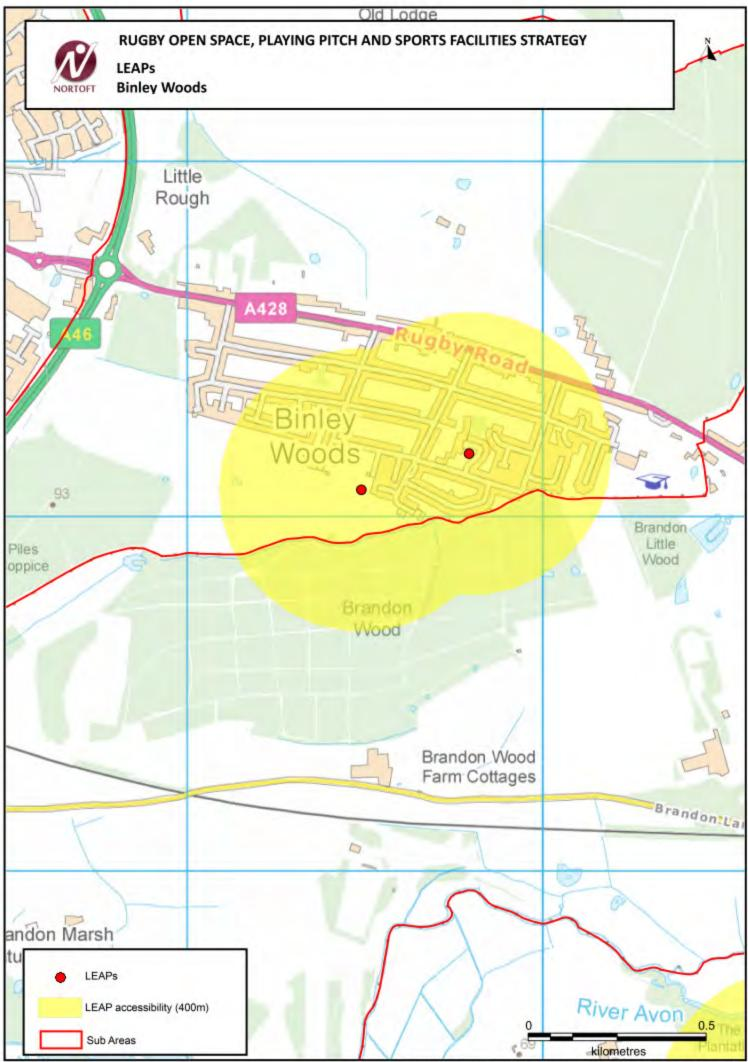
Contains Ordnance Survey data © Crown copyright and database right. 2015



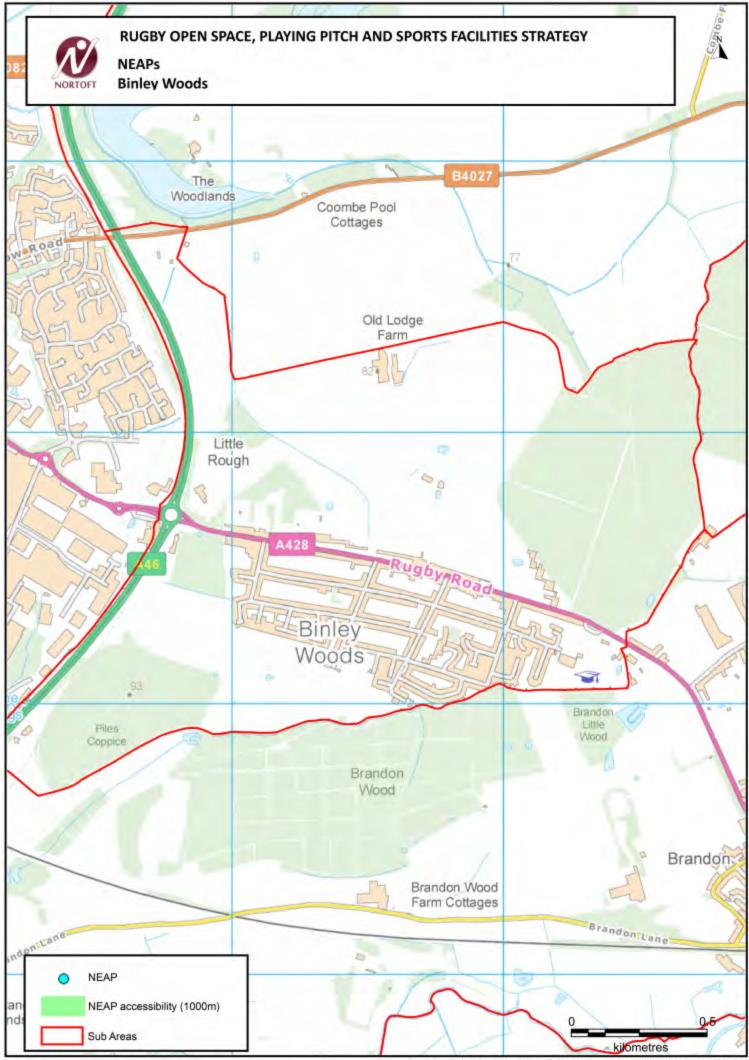
Contains Ordnance Survey data © Crown copyright and database right. 2015



Contains Ordnance Survey data © Crown copyright and database right. 2015



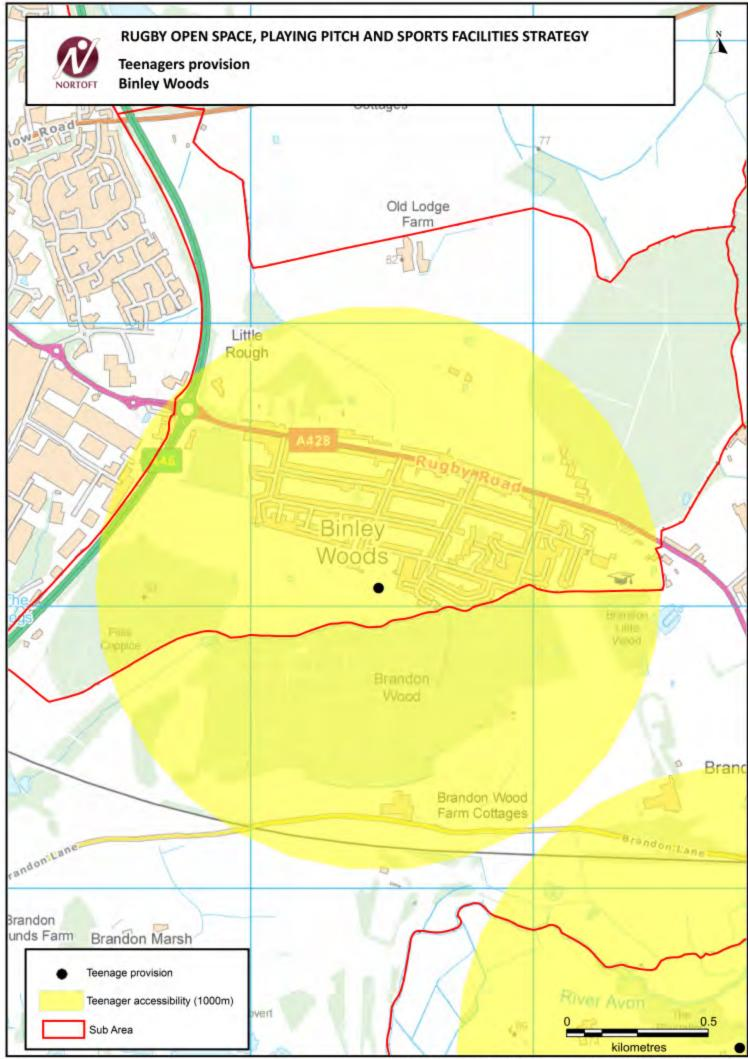
Contains Ordnance Survey data © Crown copyright and database right. 2015



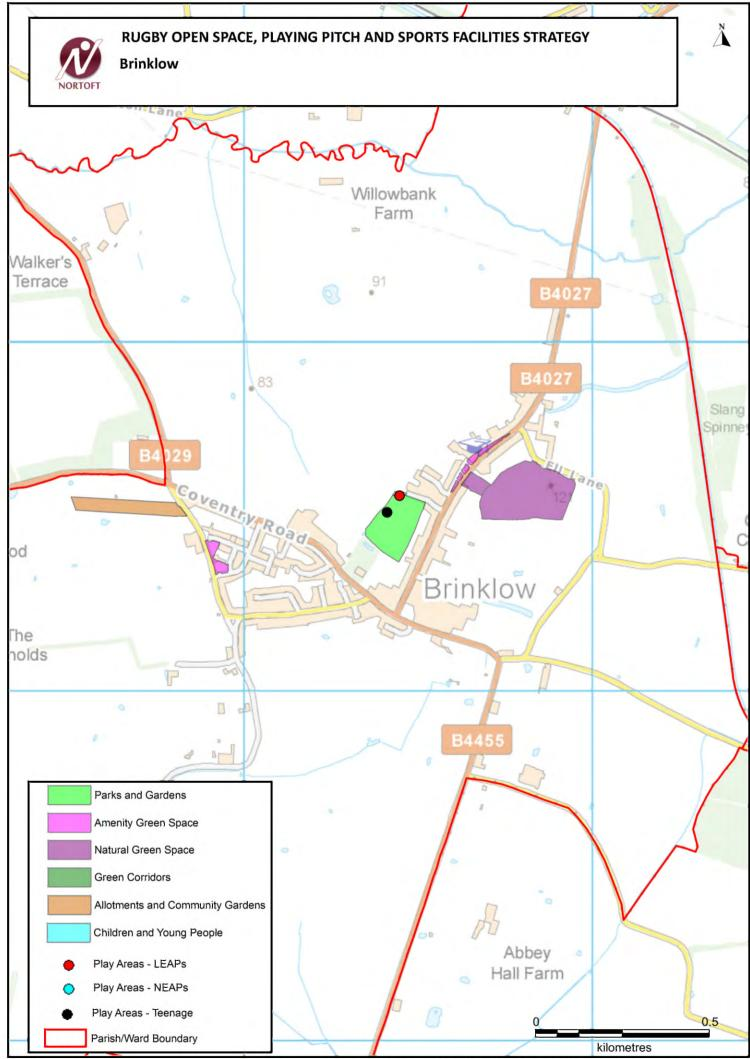
Contains Ordnance Survey data © Crown copyright and database right. 2015



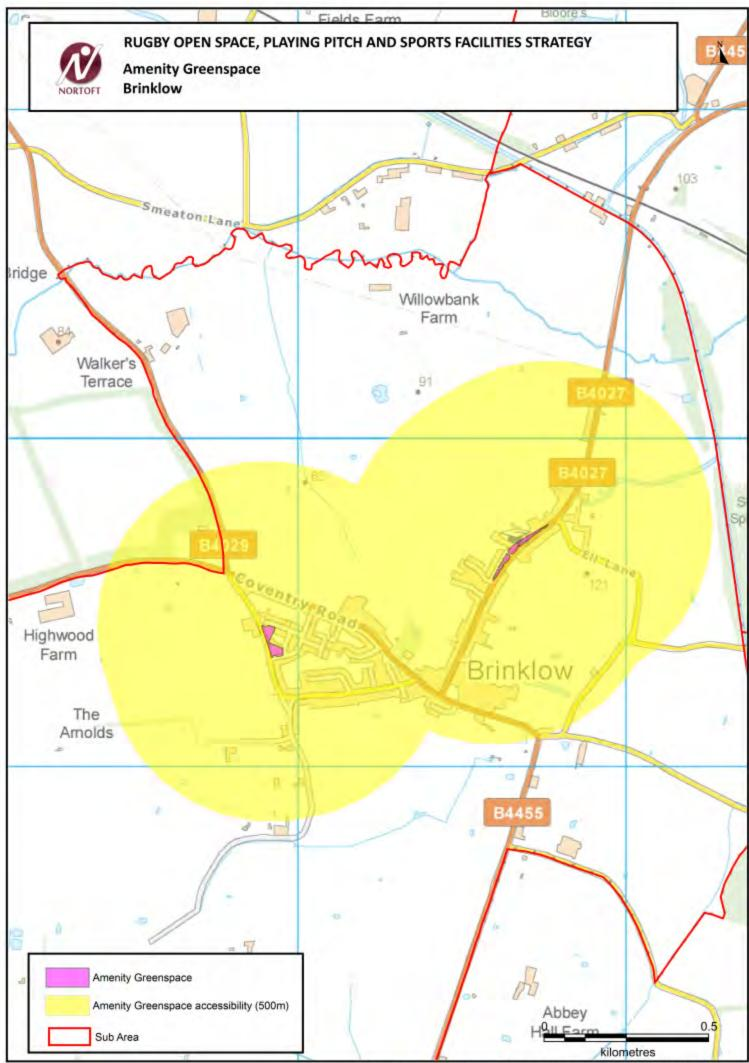
Contains Ordnance Survey data © Crown copyright and database right. 2015



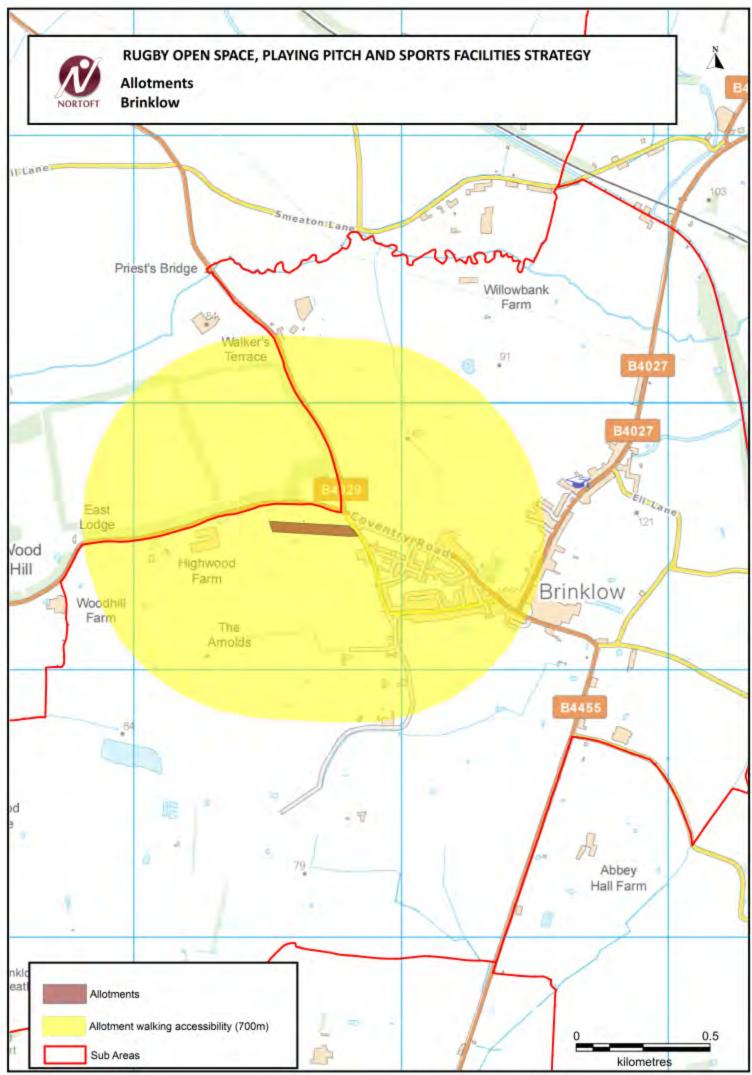
Contains Ordnance Survey data © Crown copyright and database right. 2015



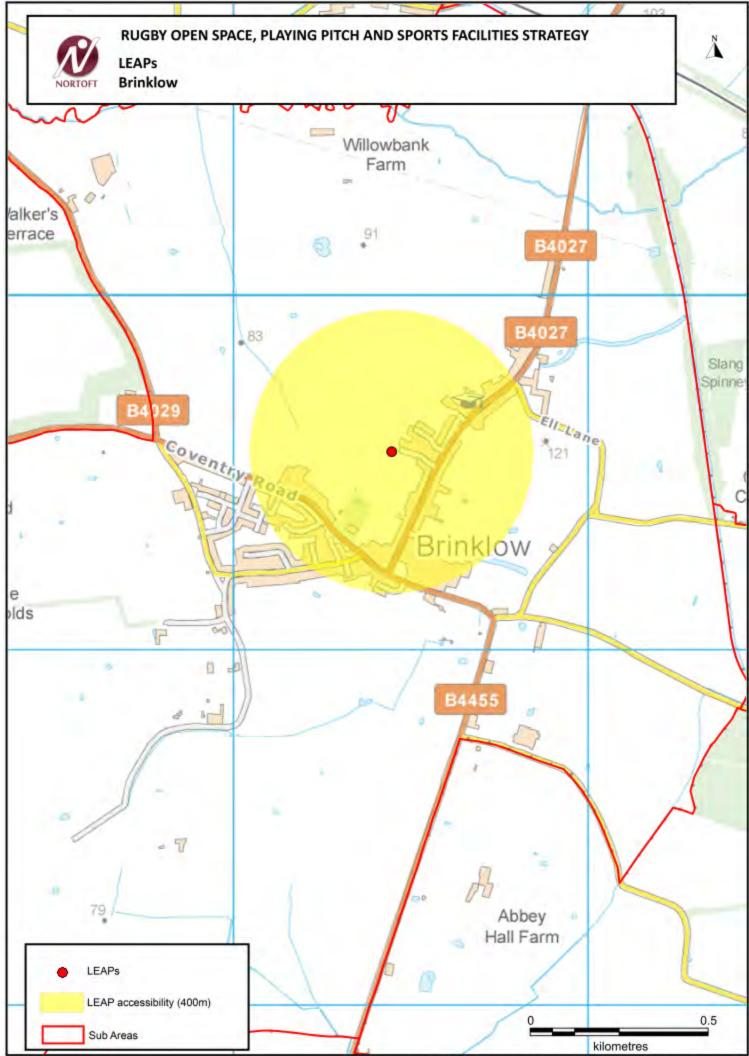
Contains Ordnance Survey data © Crown copyright and database right. 2015



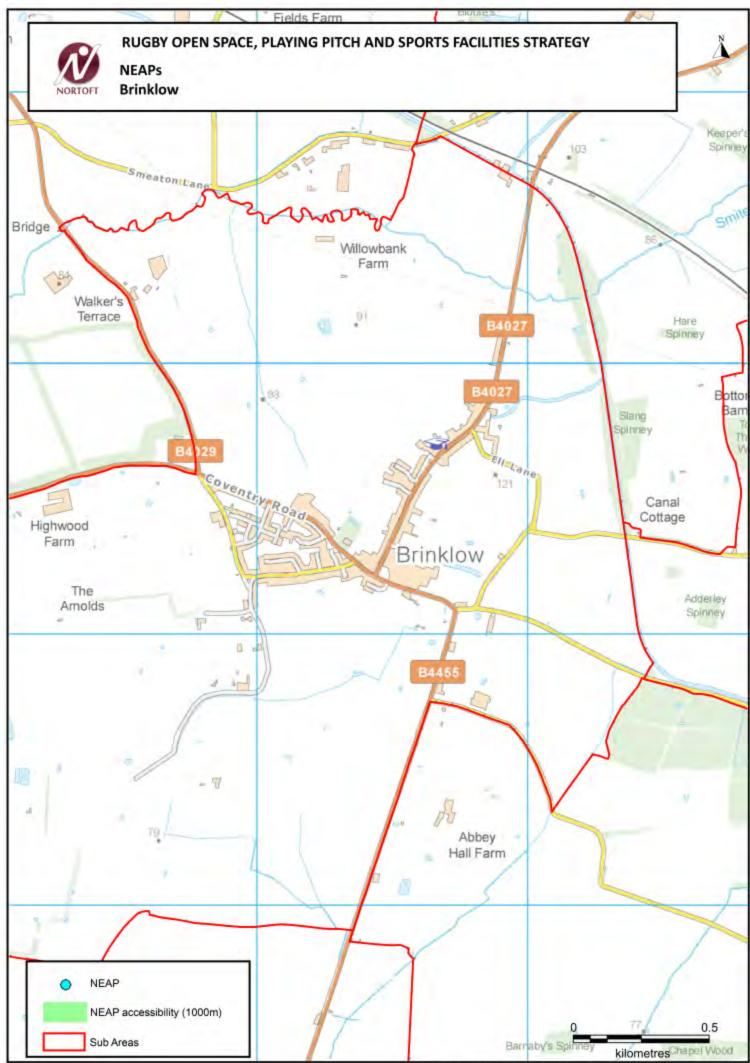
Contains Ordnance Survey data © Crown copyright and database right. 2015



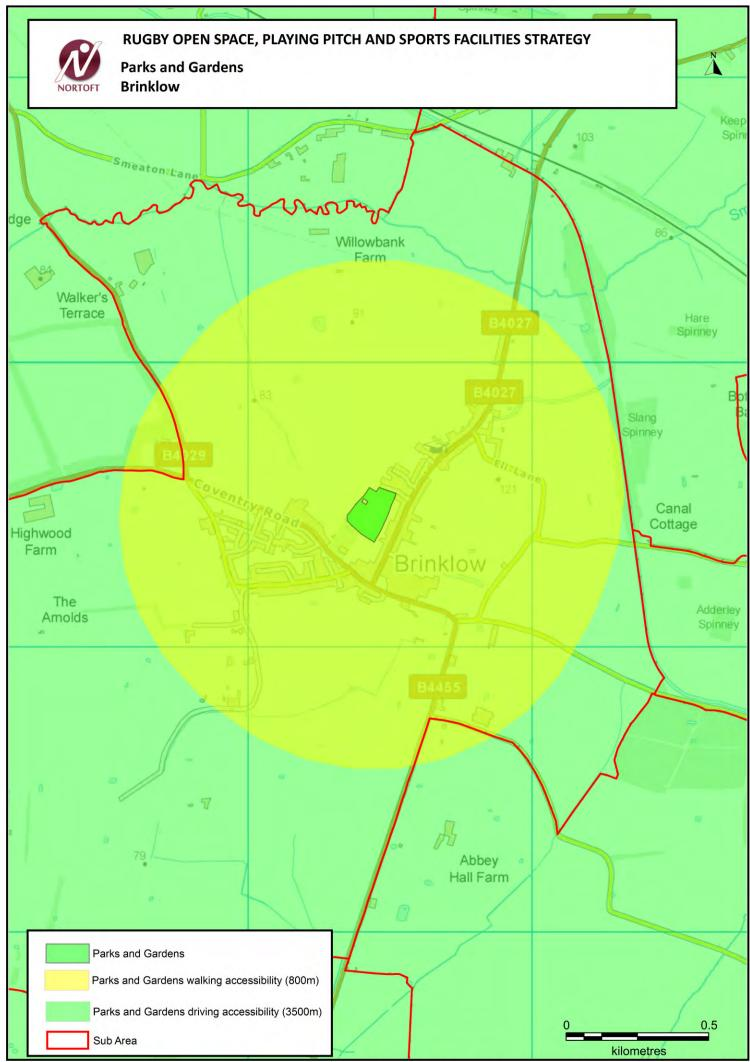
Contains Ordnance Survey data C Crown copyright and database right. 2015



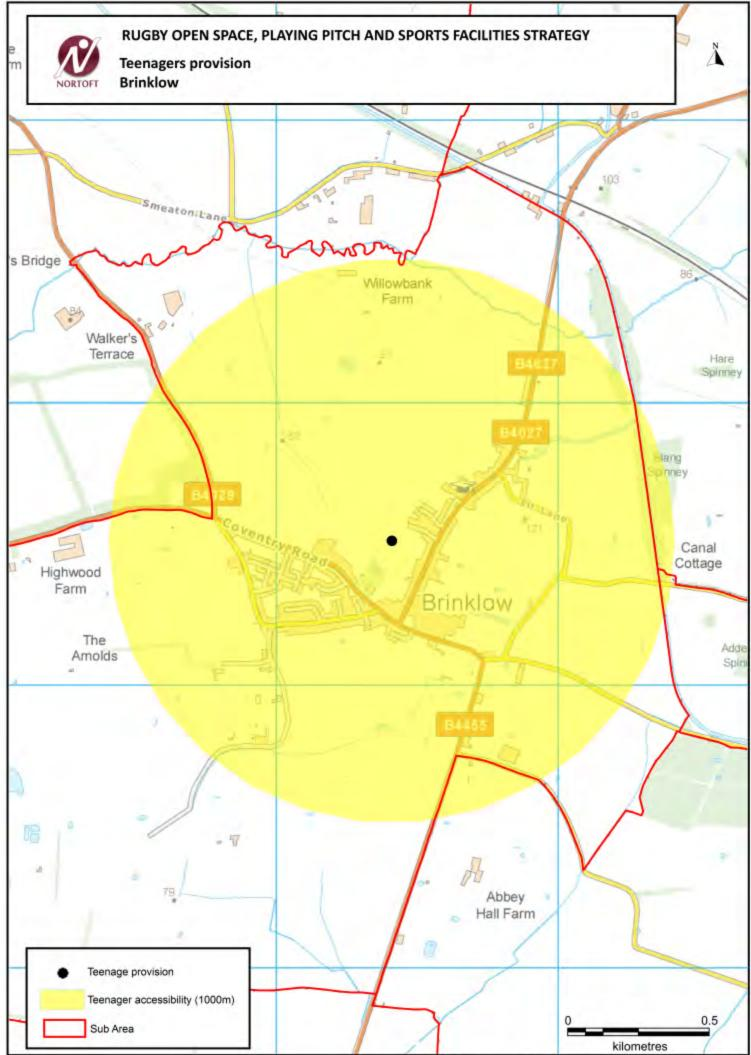
Contains Ordnance Survey data © Crown copyright and database right. 2015



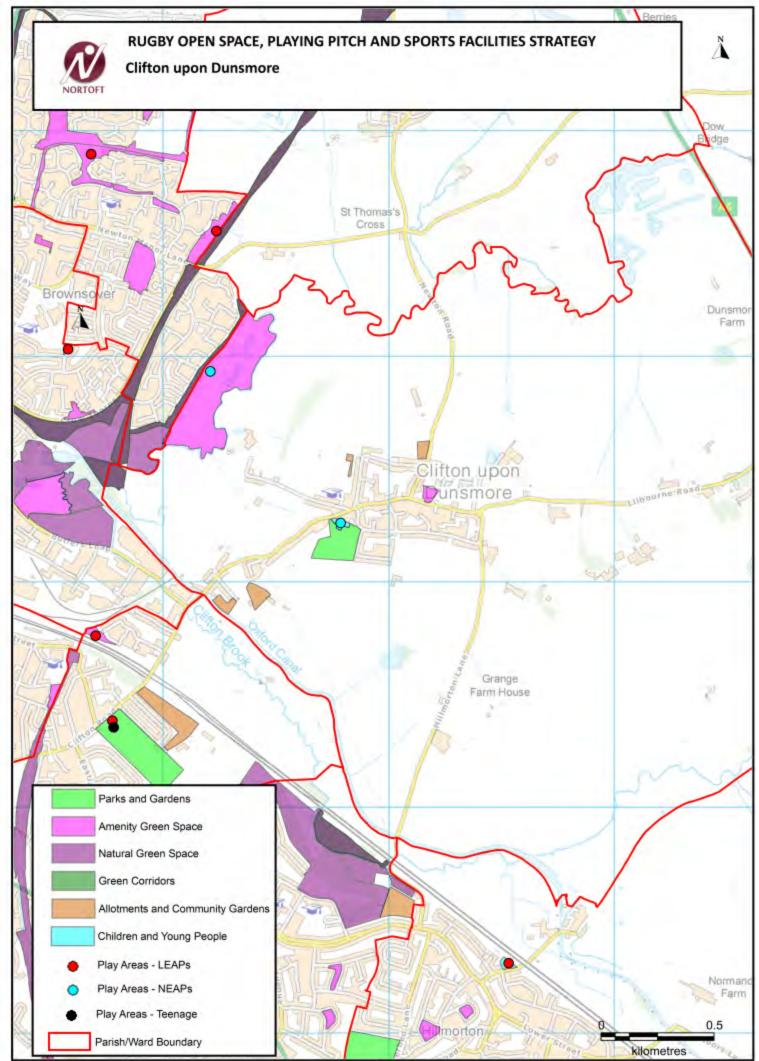
Contains Ordnance Survey data © Crown copyright and database right. 2015



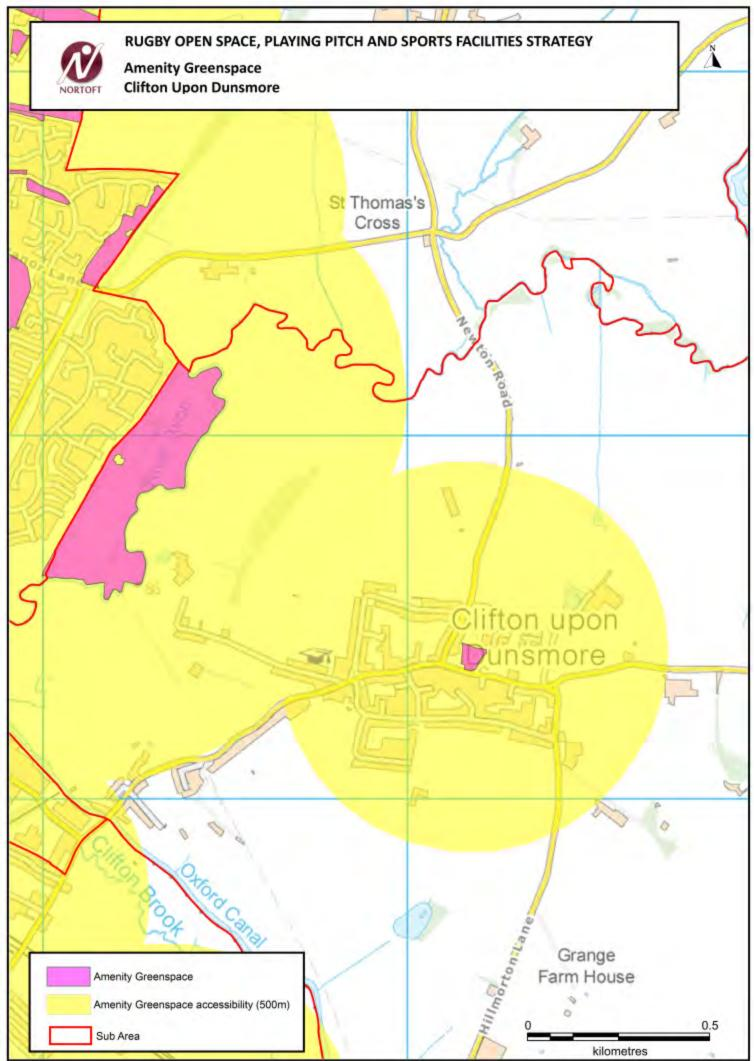
Contains Ordnance Survey data © Crown copyright and database right. 2015



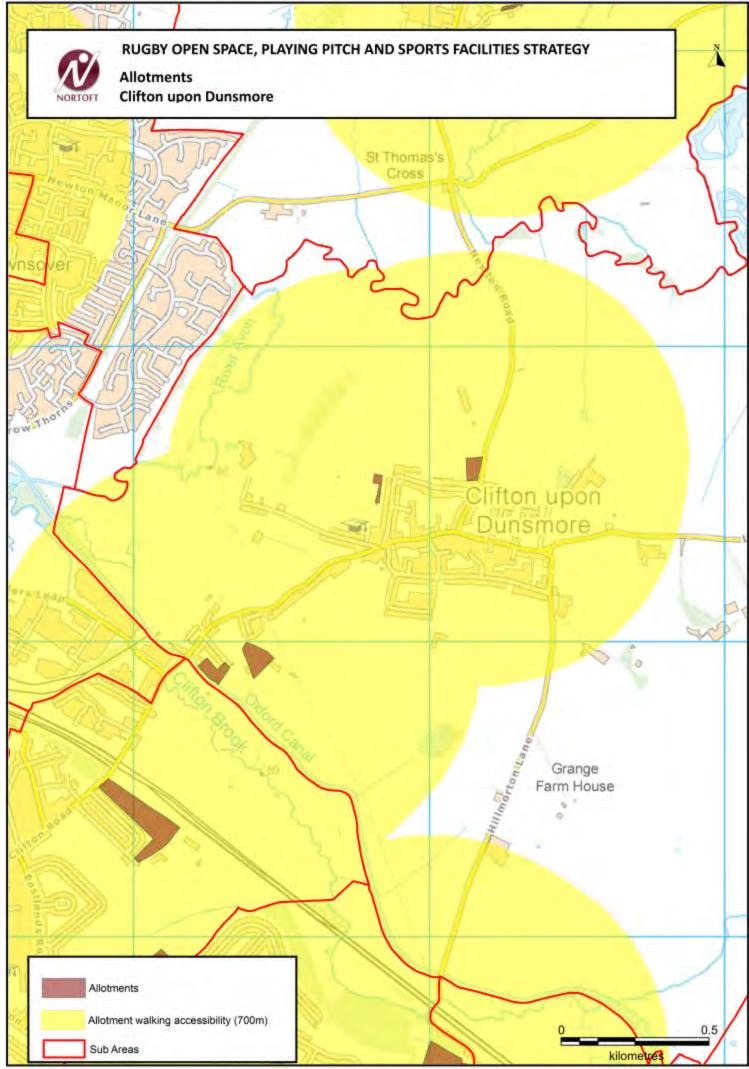
Contains Ordnance Survey data © Crown copyright and database right. 2015



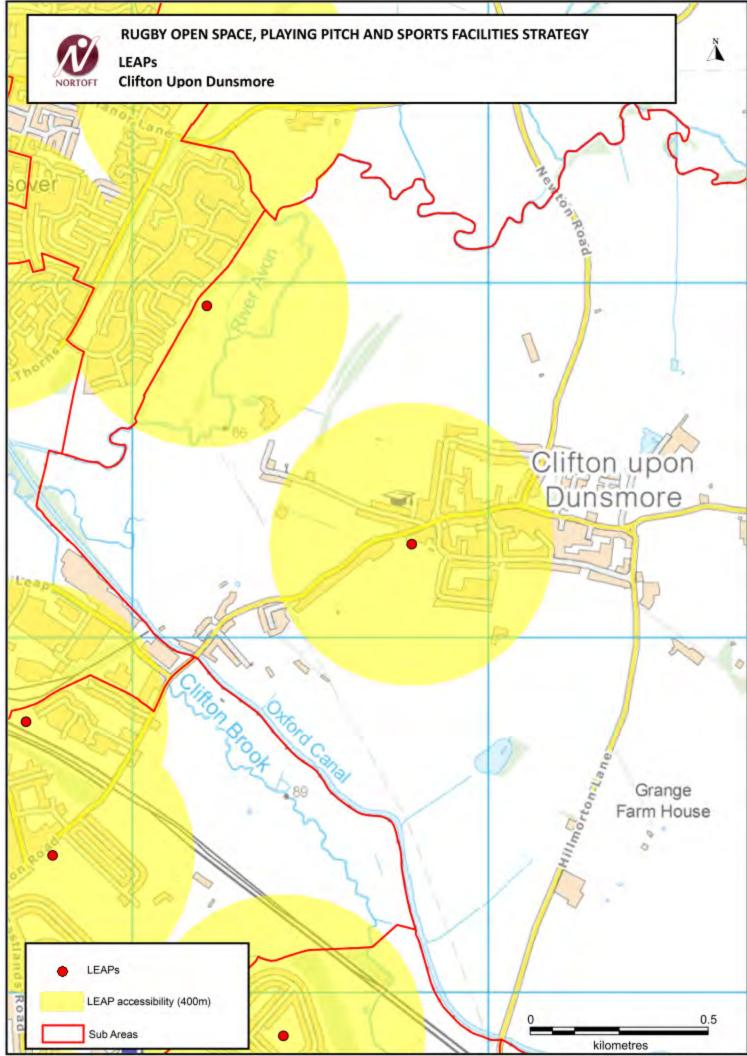
Contains Ordnance Survey data © Crown copyright and database right. 2015



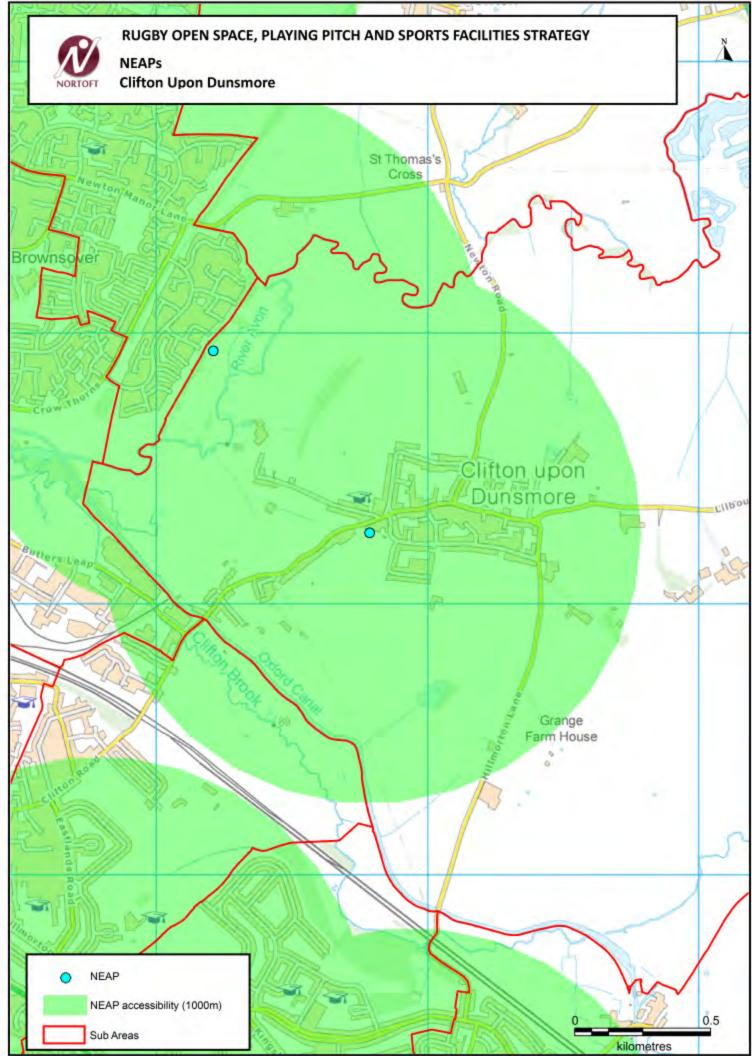
Contains Ordnance Survey data © Crown copyright and database right. 2015



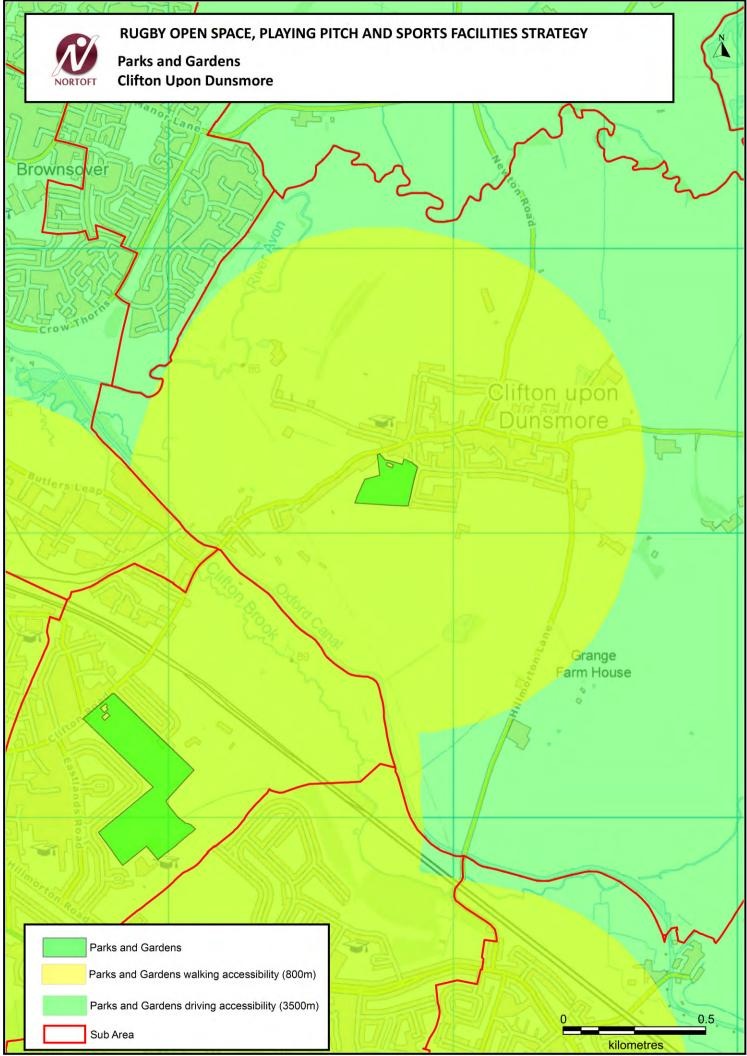
Contains Ordnance Survey data © Crown copyright and database right. 2015



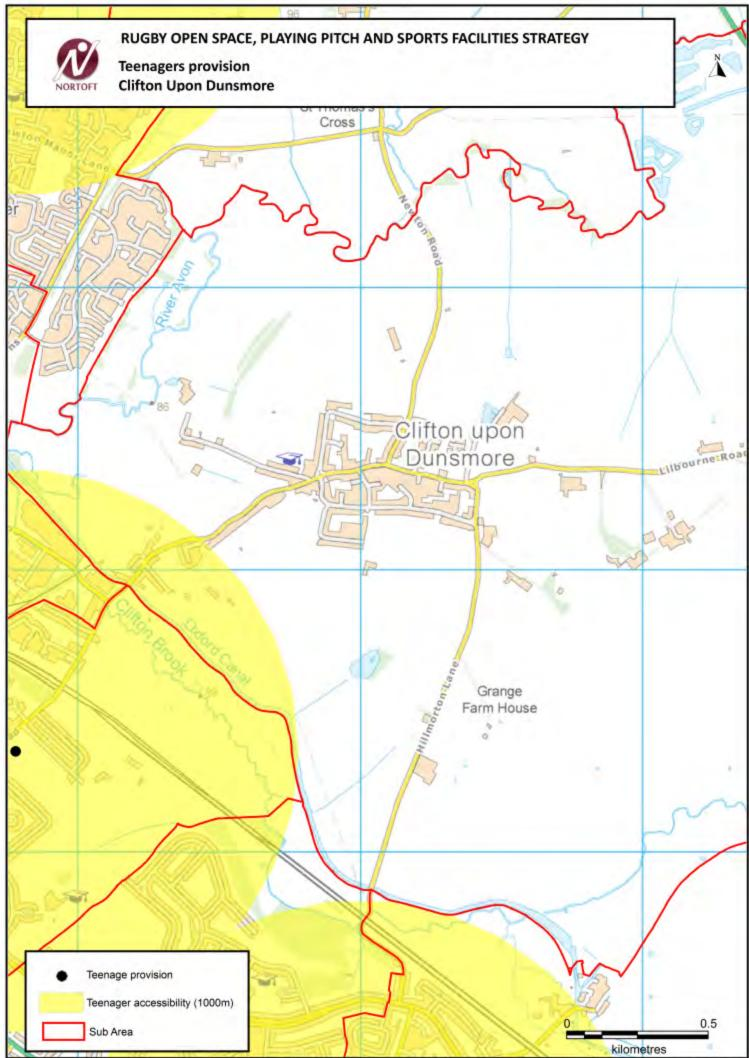
Contains Ordnance Survey data © Crown copyright and database right. 2015



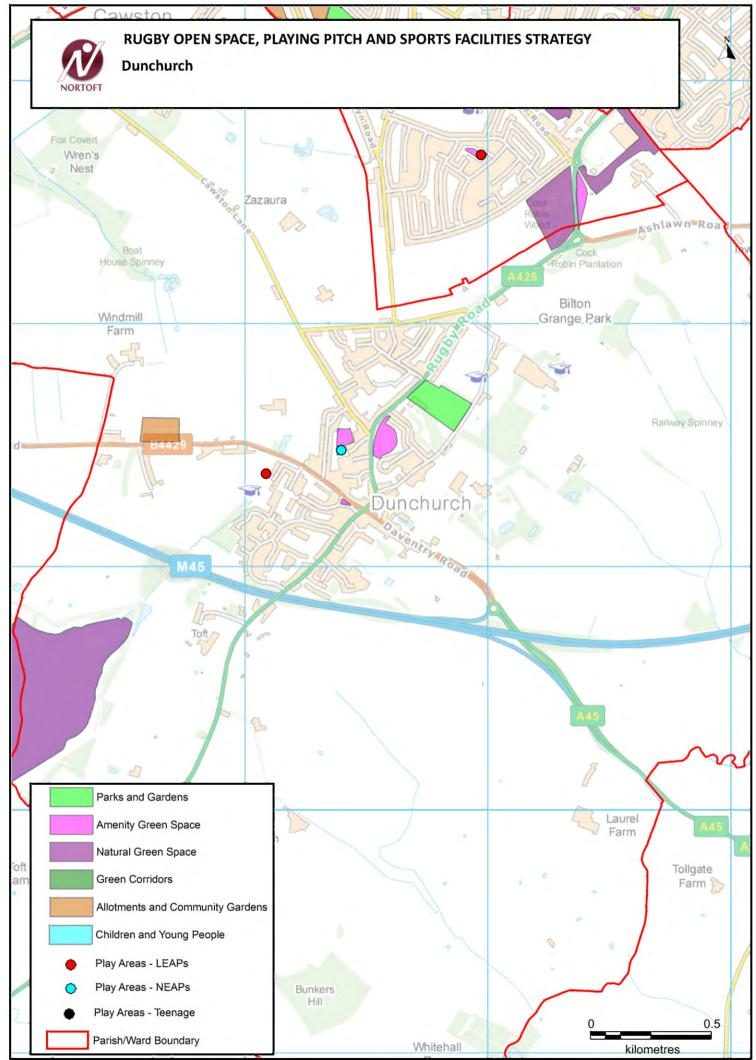
Contains Ordnance Survey data © Crown copyright and database right. 2015



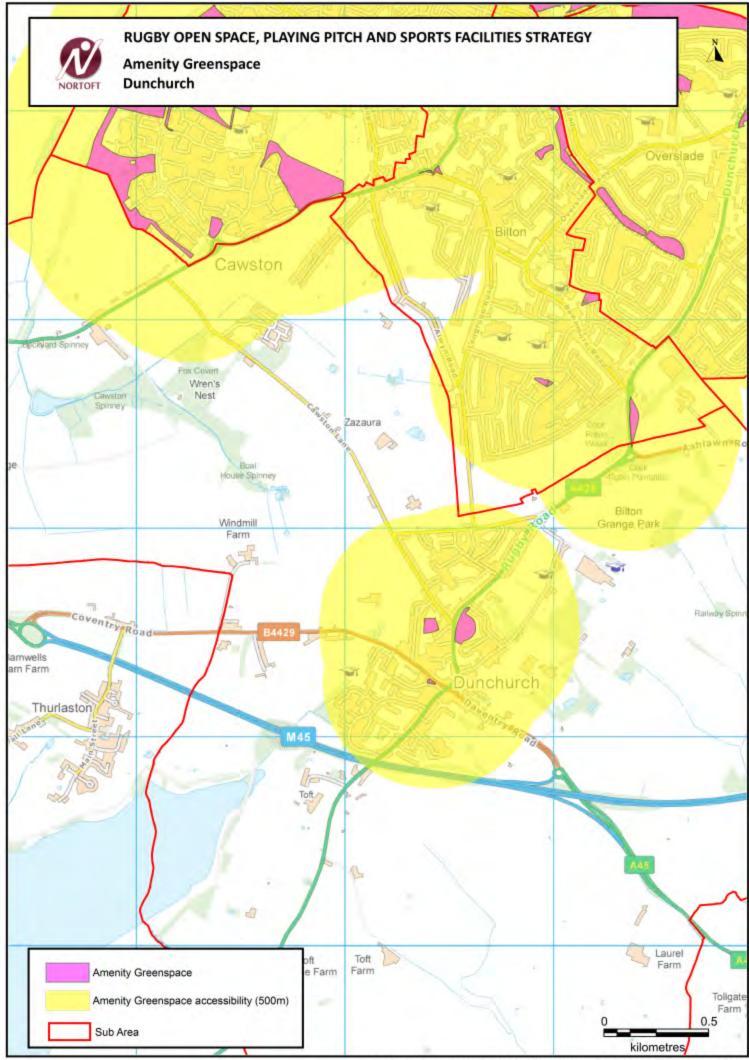
Contains Ordnance Survey data © Crown copyright and database right. 2015



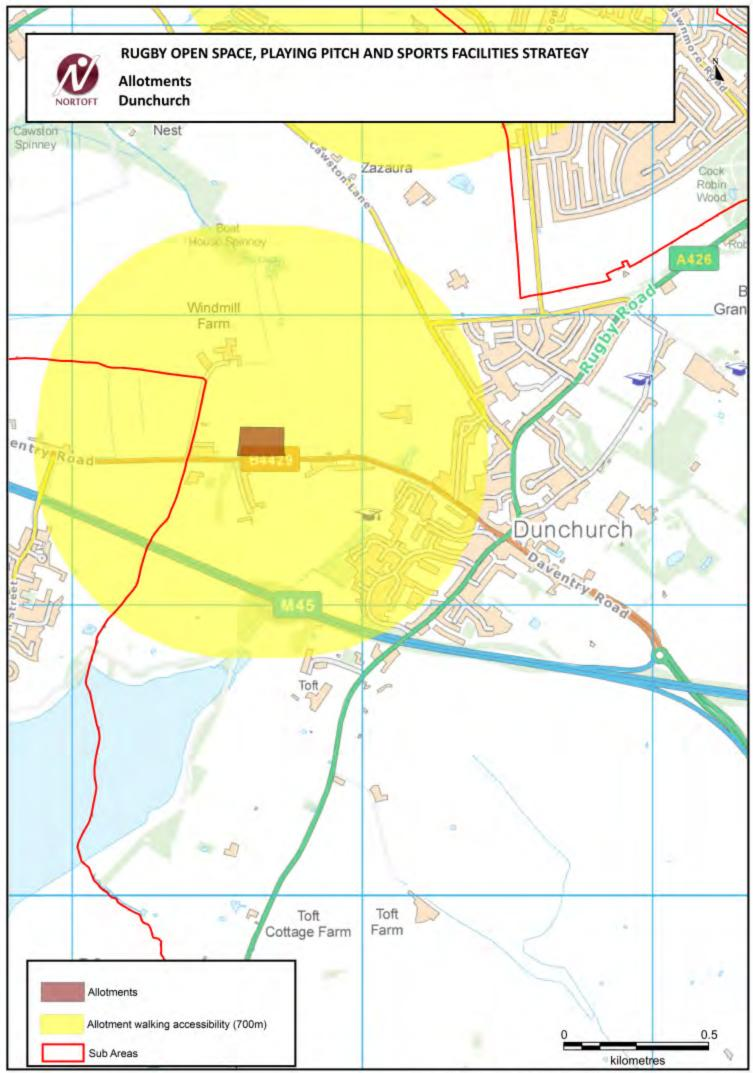
Contains Ordnance Survey data © Crown copyright and database right. 2015



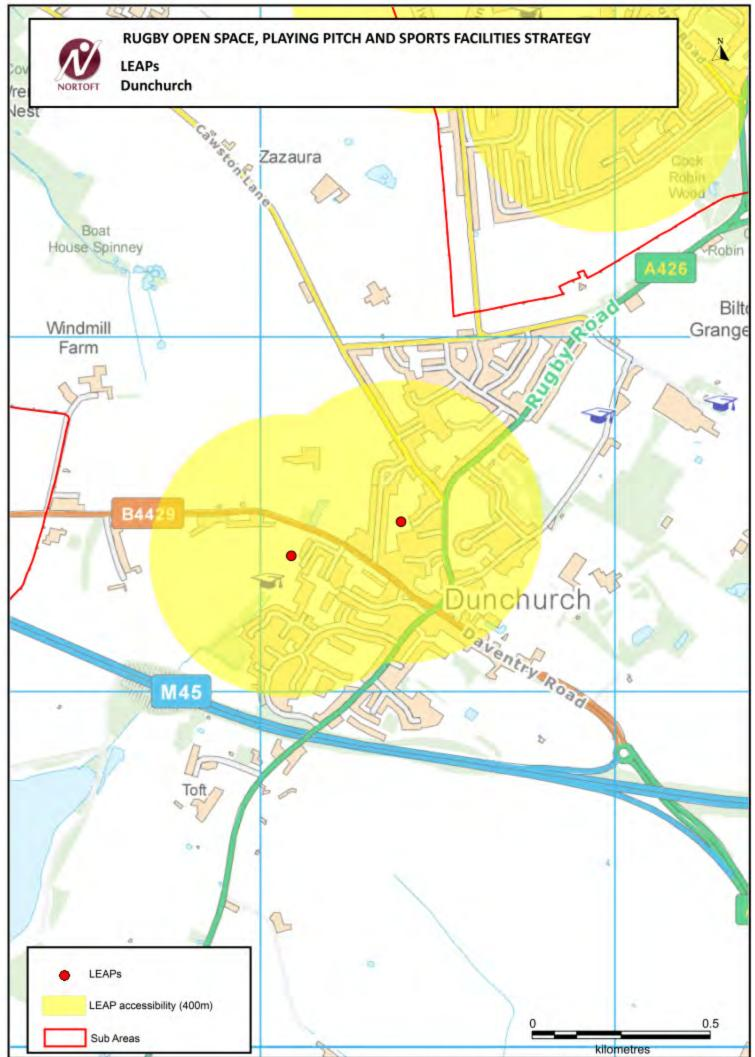
Contains Ordnance Survey data © Crown copyright and database right. 2015



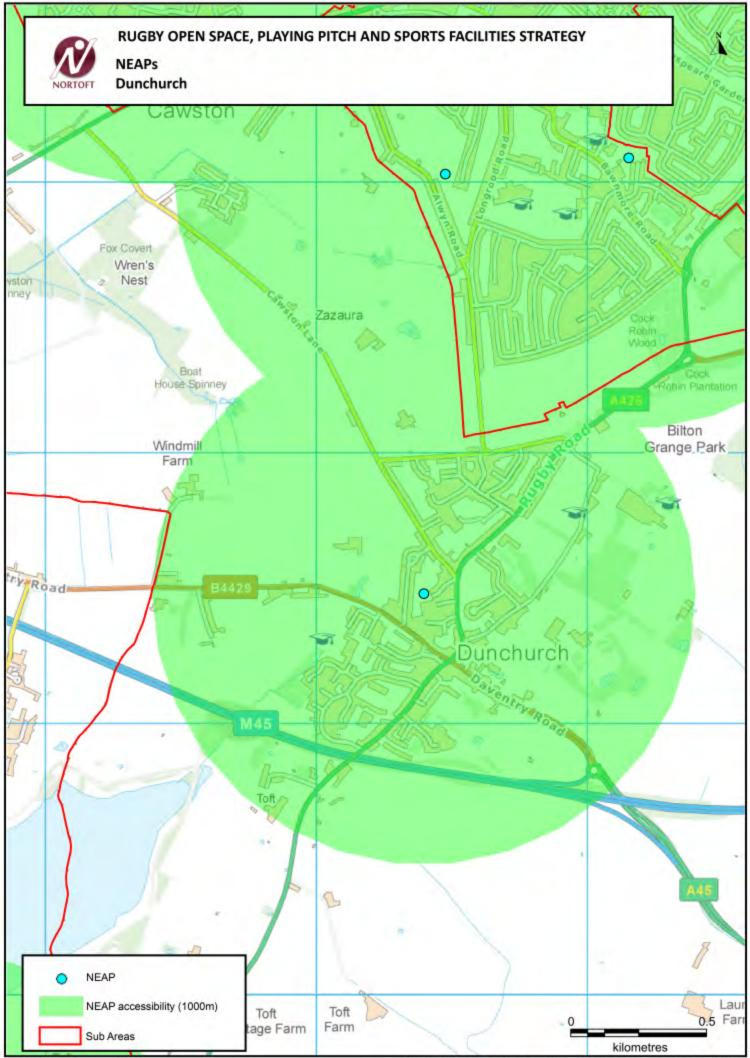
Contains Ordnance Survey data © Crown copyright and database right. 2015



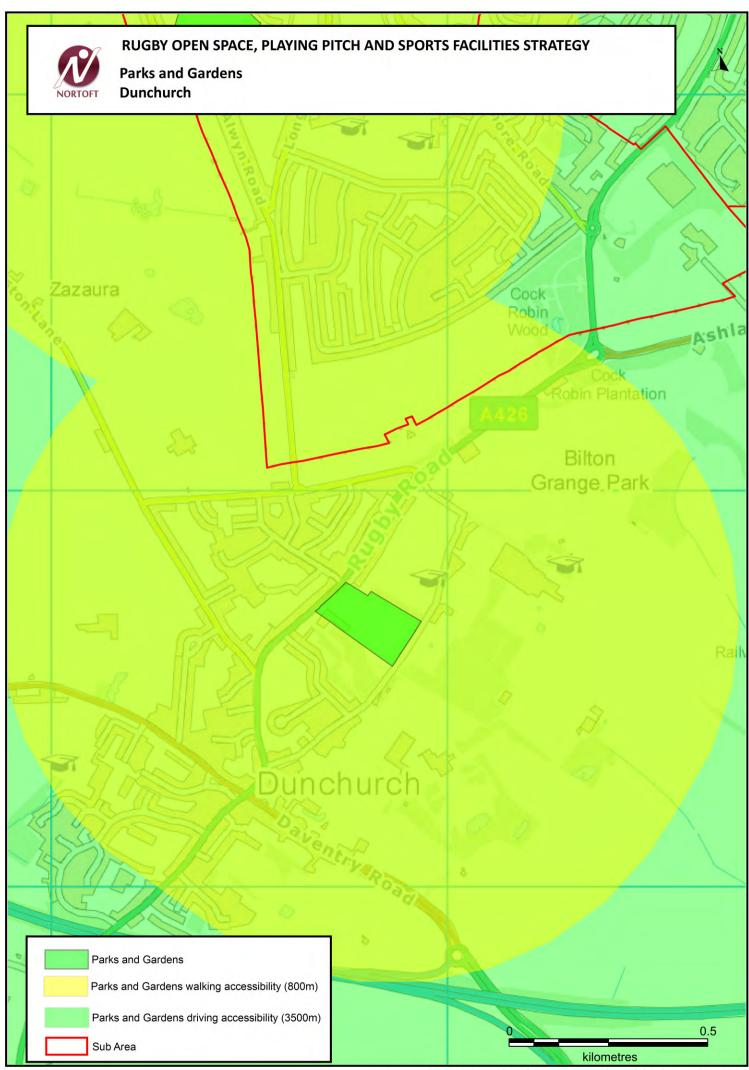
Contains Ordnance Survey data © Crown copyright and database right. 2015



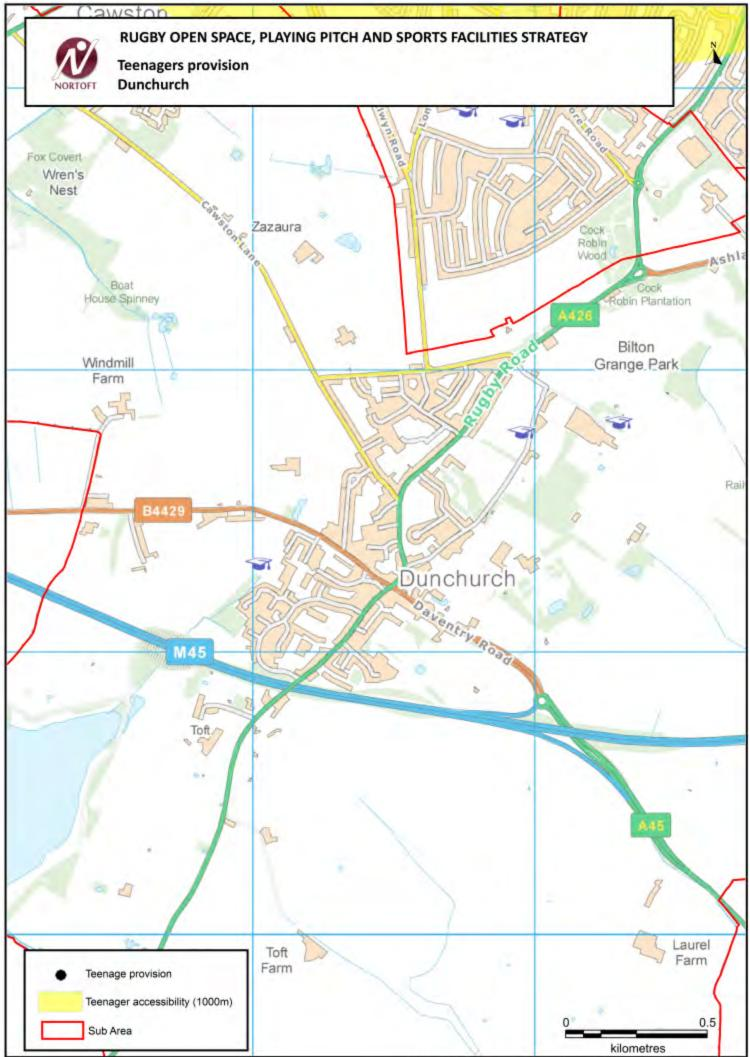
Contains Ordnance Survey data © Crown copyright and database right. 2015



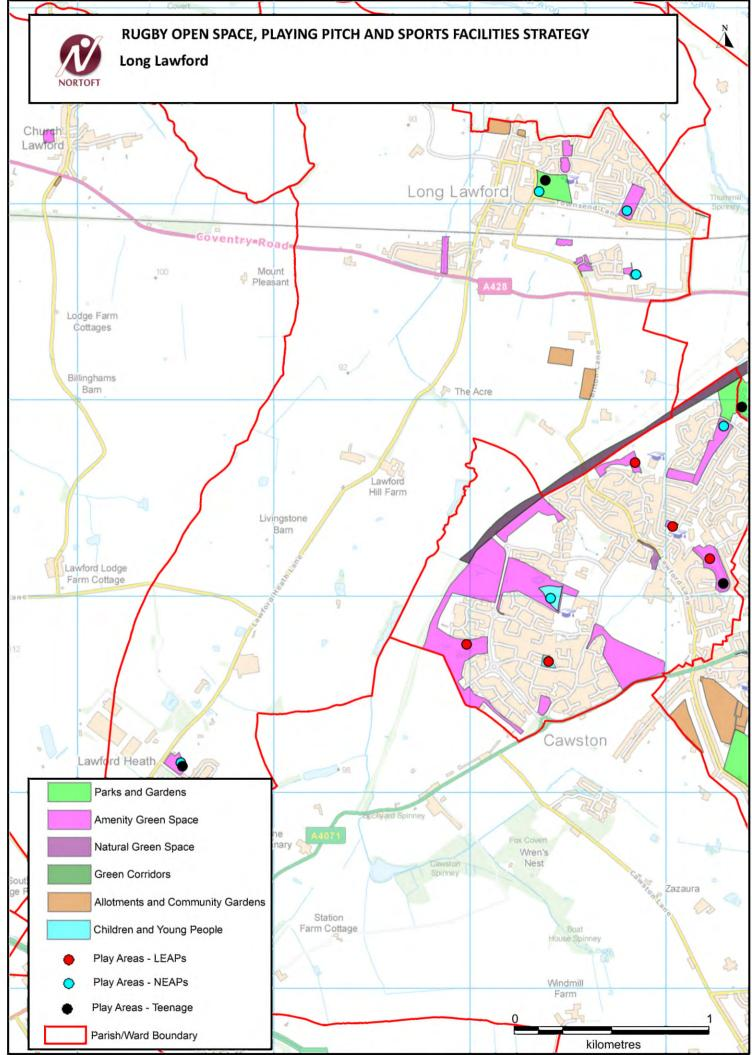
Contains Ordnance Survey data © Crown copyright and database right. 2015



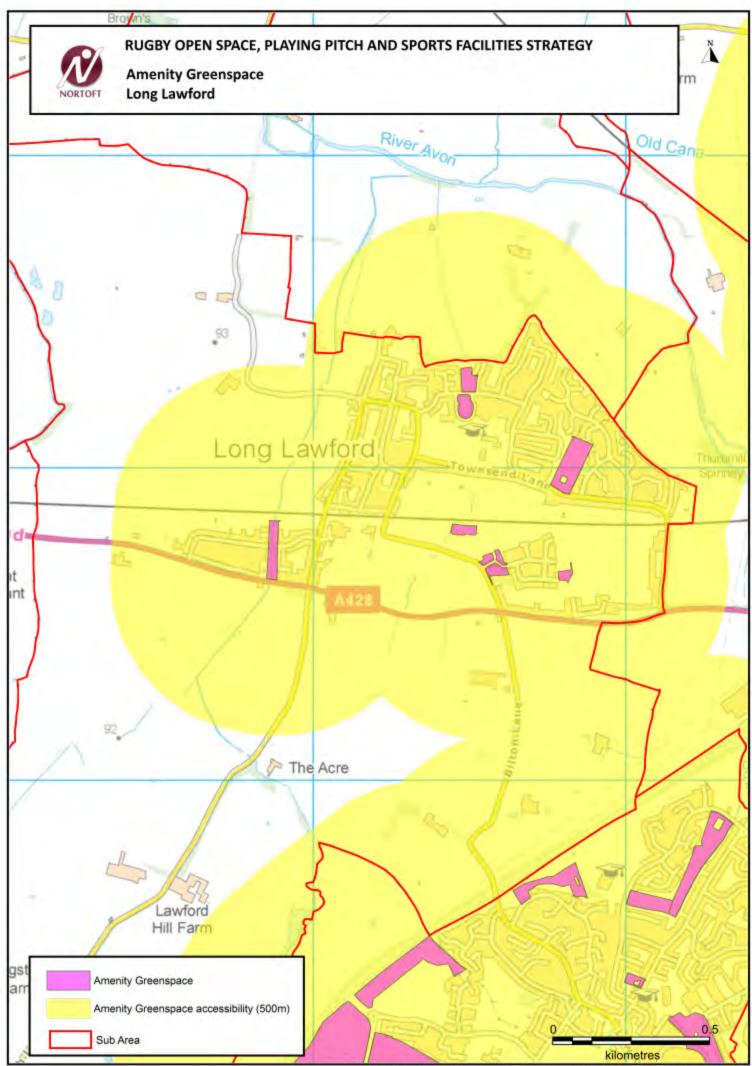
Contains Ordnance Survey data © Crown copyright and database right. 2015



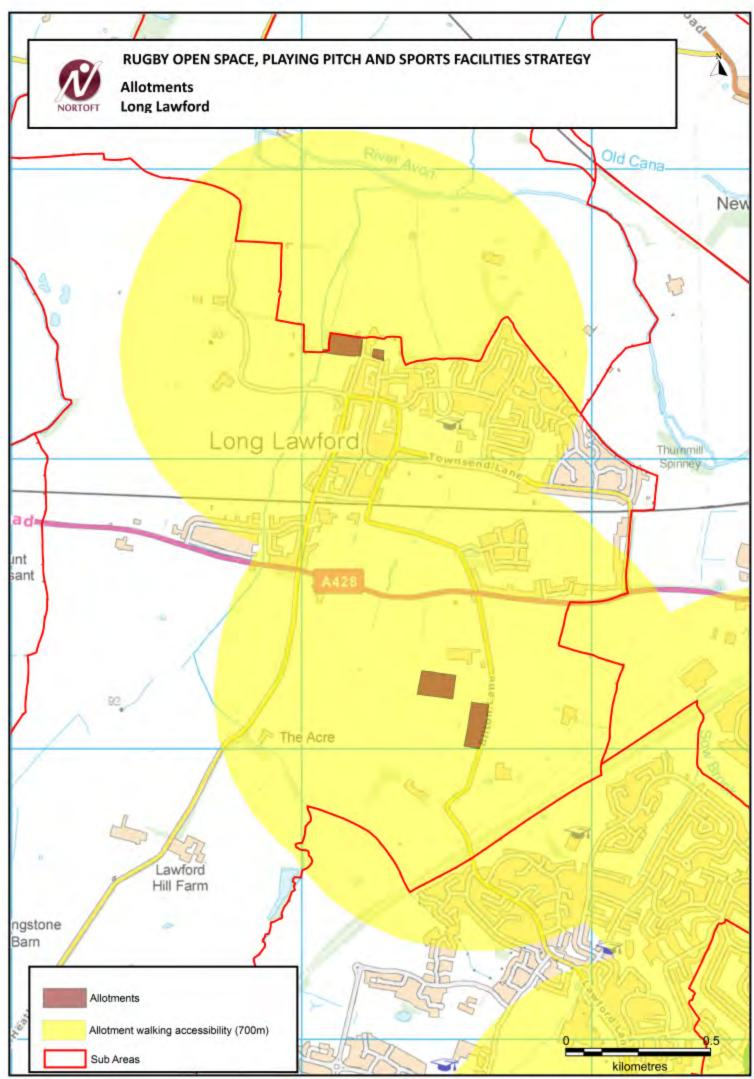
Contains Ordnance Survey data © Crown copyright and database right. 2015



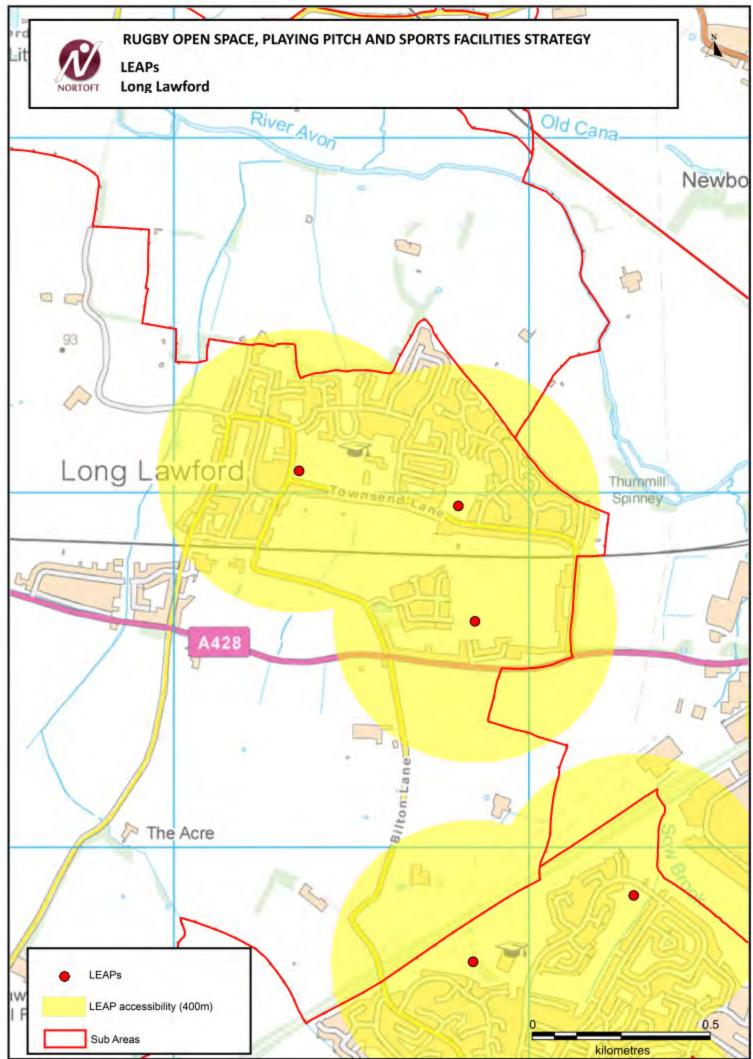
Contains Ordnance Survey data © Crown copyright and database right. 2015



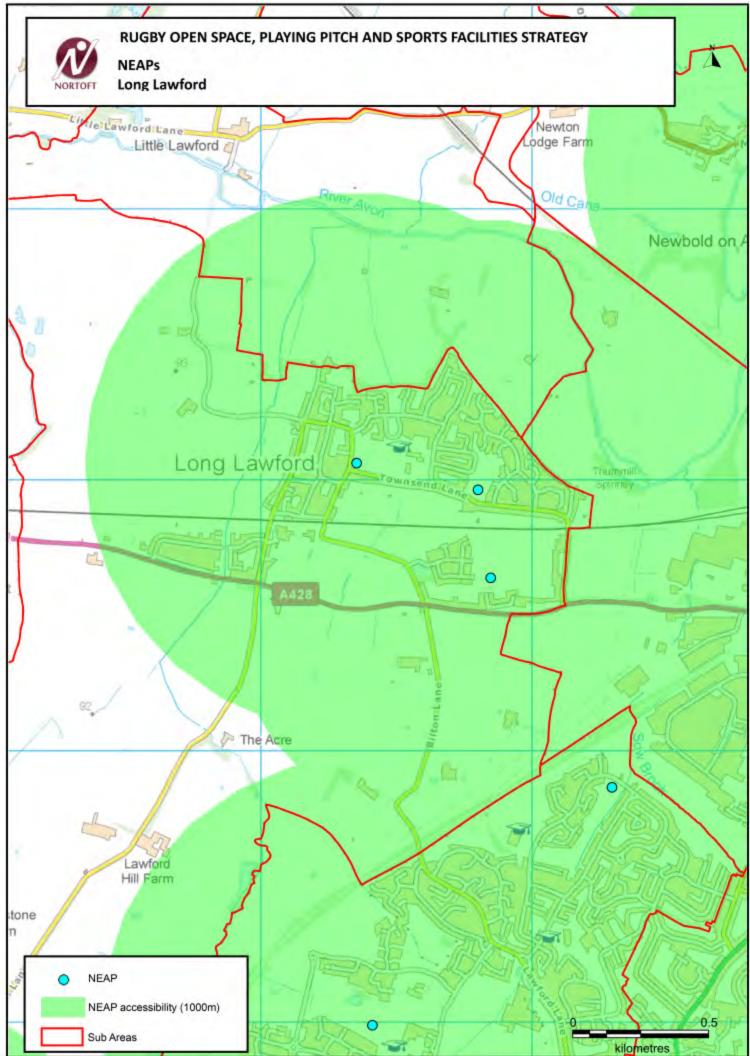
Contains Ordnance Survey data © Crown copyright and database right. 2015



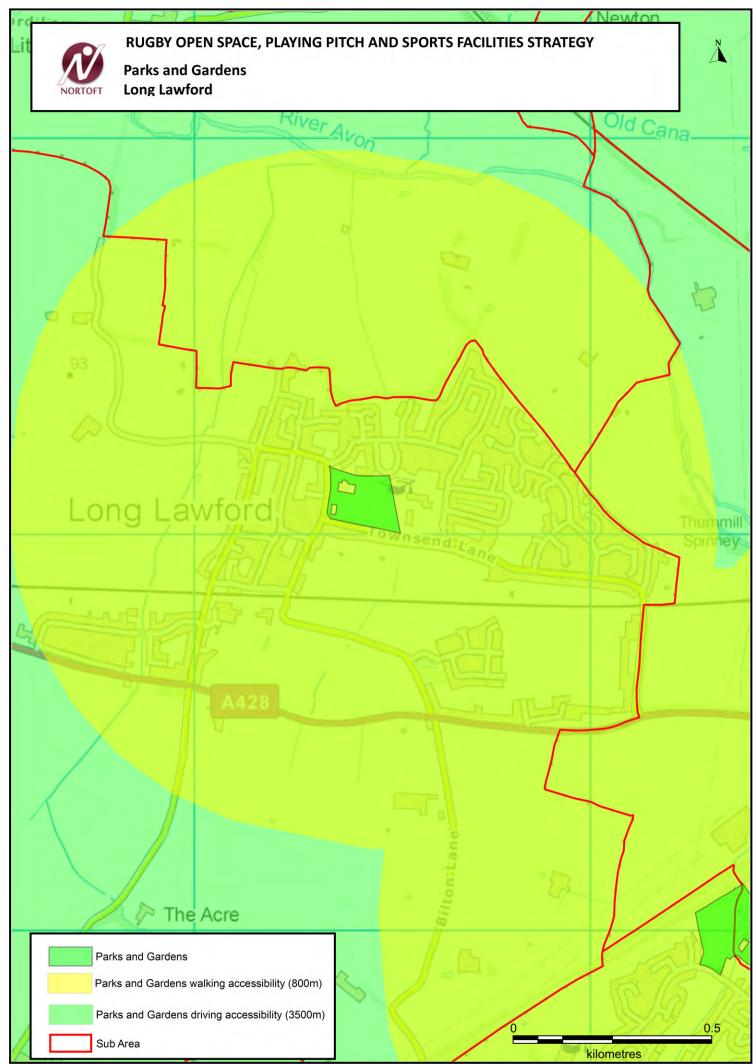
Contains Ordnance Survey data © Crown copyright and database right. 2015



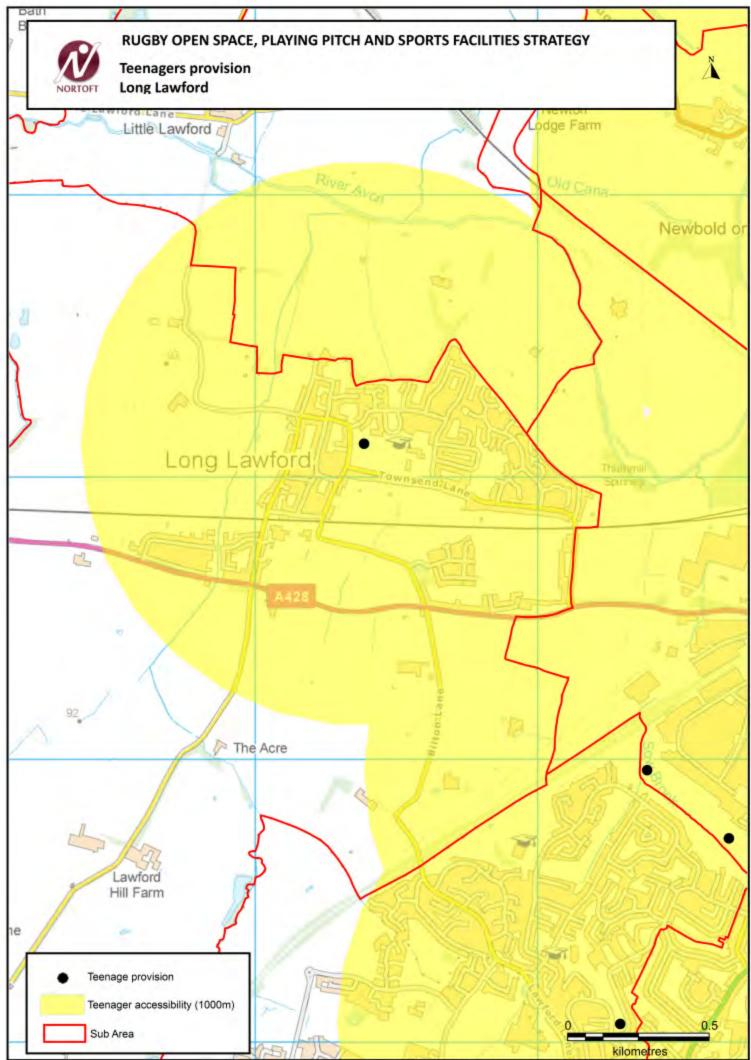
Contains Ordnance Survey data © Crown copyright and database right. 2015



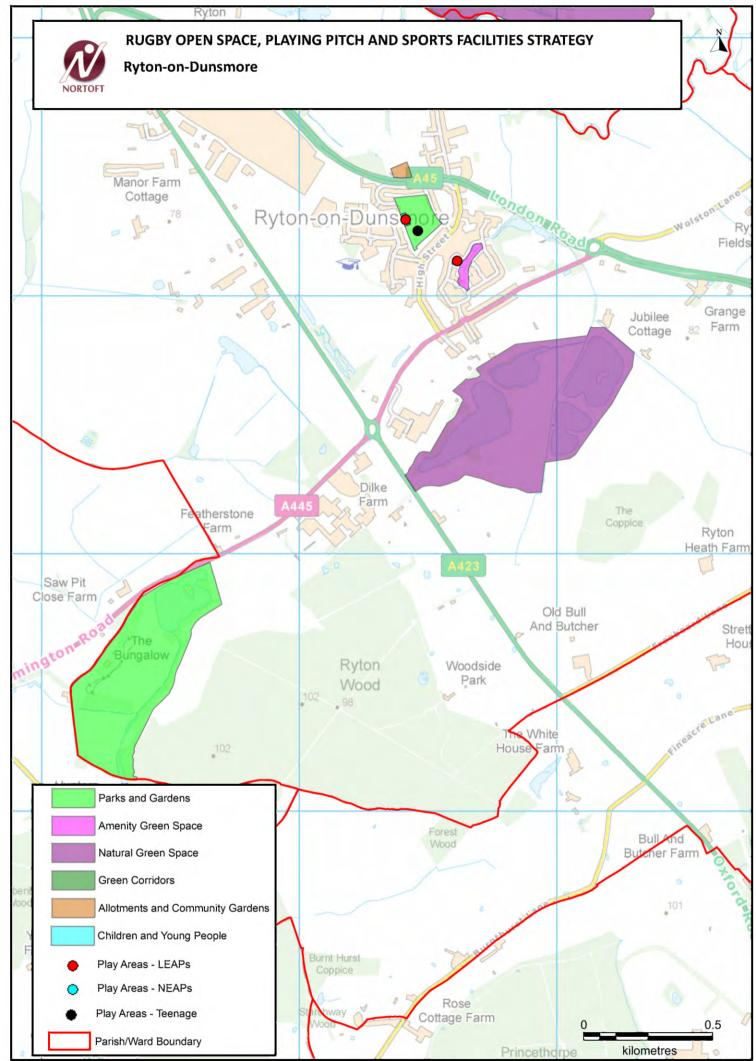
Contains Ordnance Survey data © Crown copyright and database right. 2015



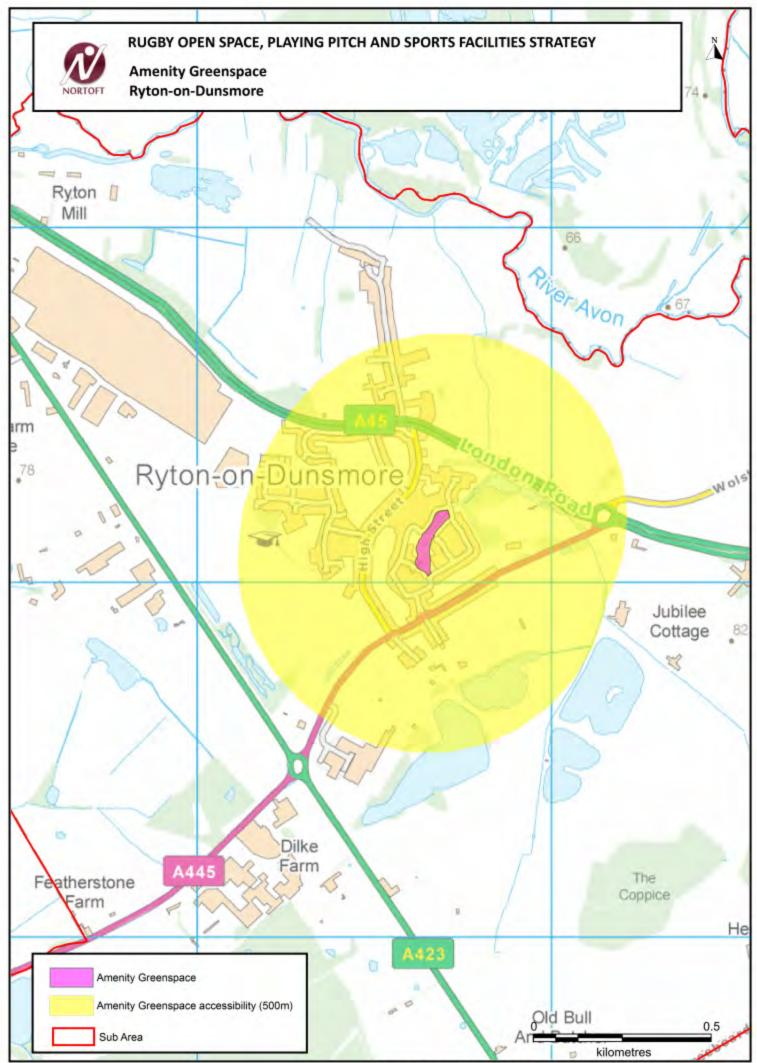
Contains Ordnance Survey data © Crown copyright and database right. 2015



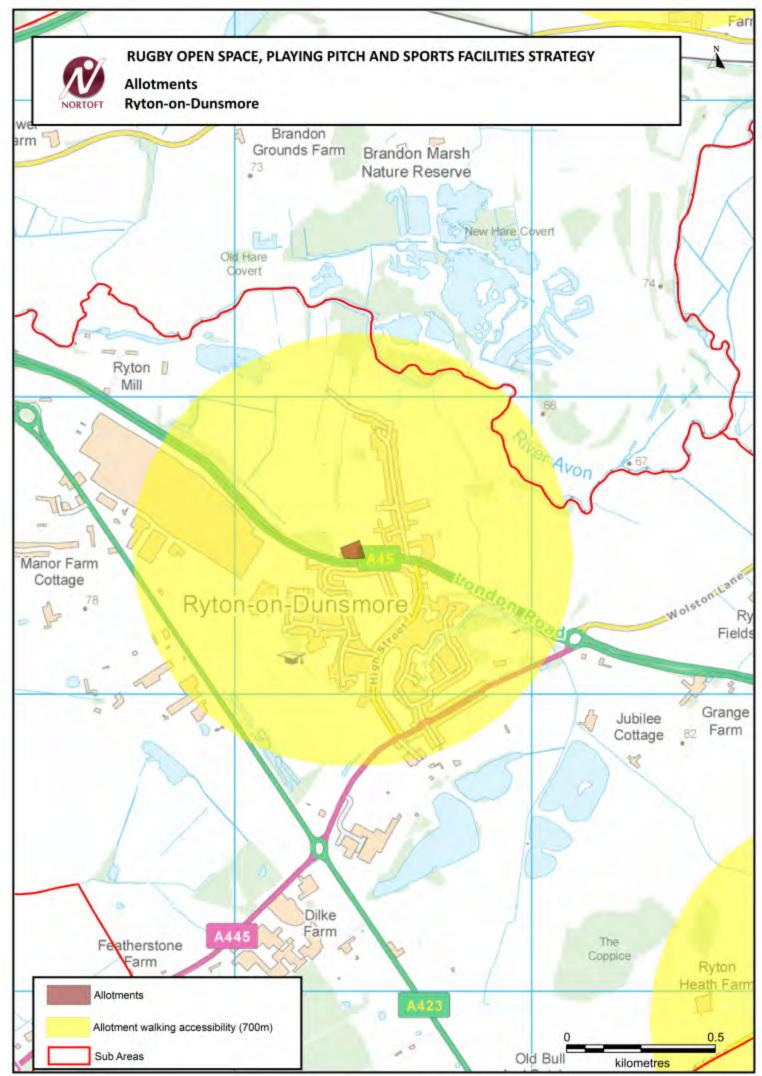
Contains Ordnance Survey data © Crown copyright and database right. 2015



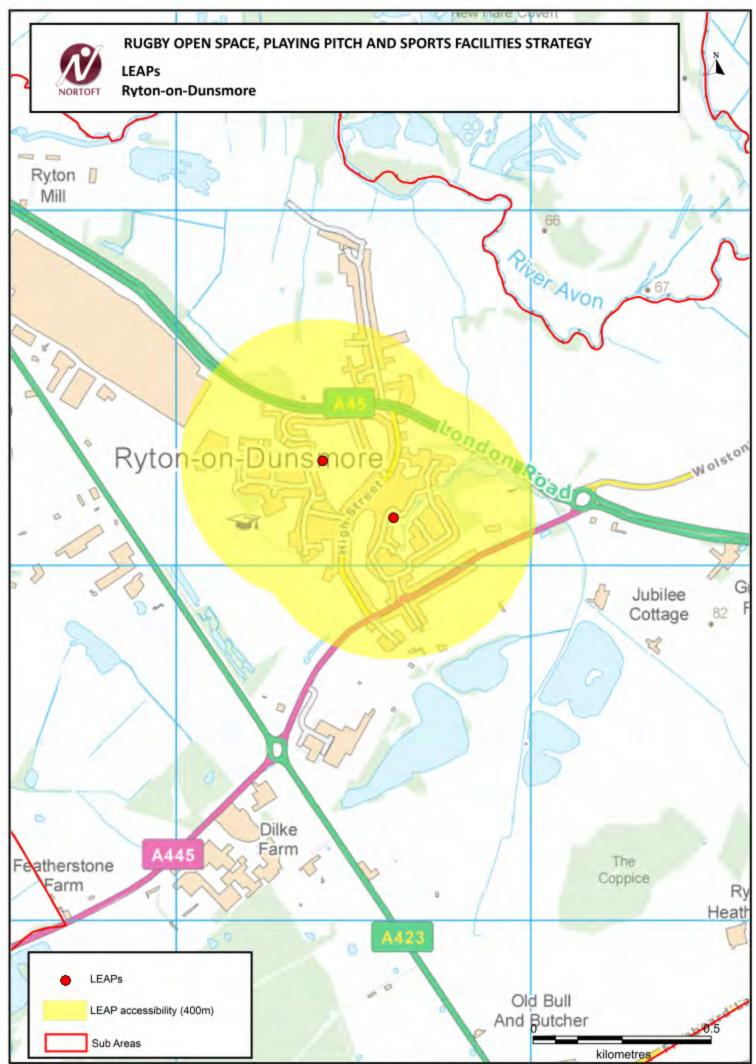
Contains Ordnance Survey data © Crown copyright and database right. 2015



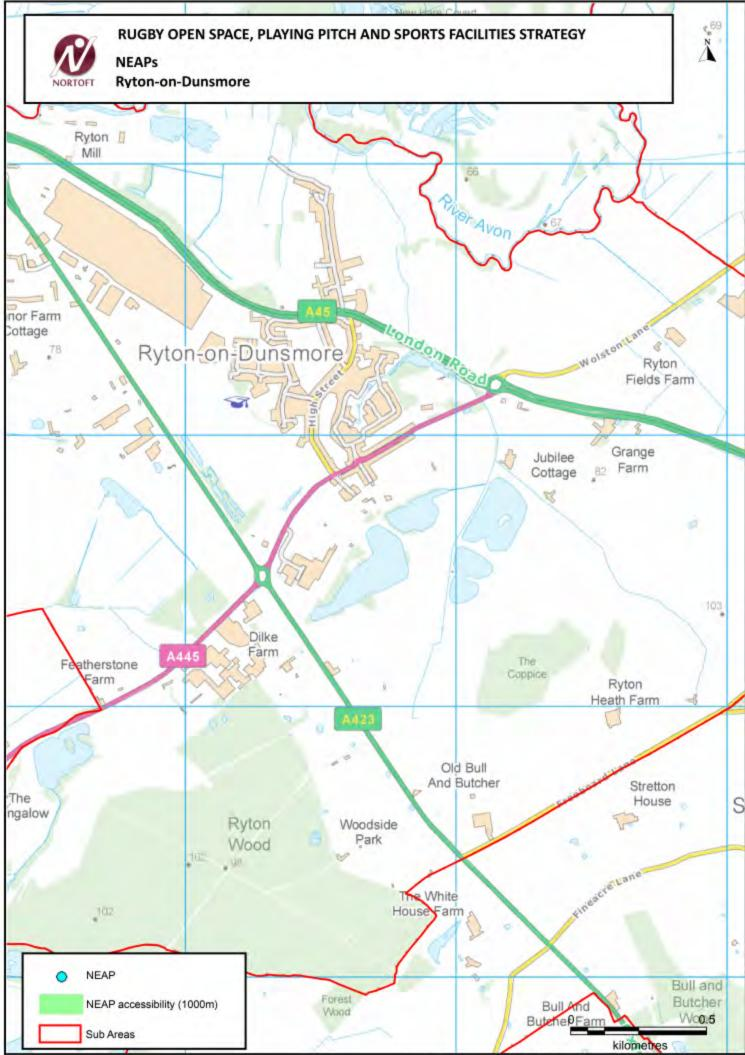
Contains Ordnance Survey data © Crown copyright and database right. 2015



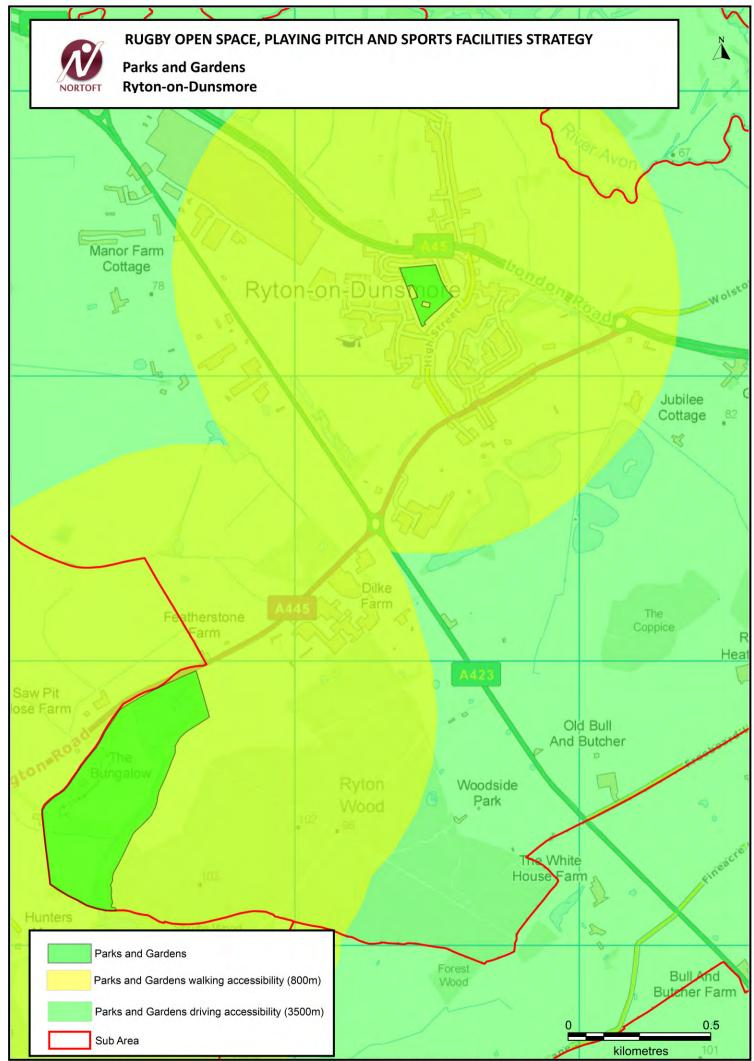
Contains Ordnance Survey data © Crown copyright and database right. 2015



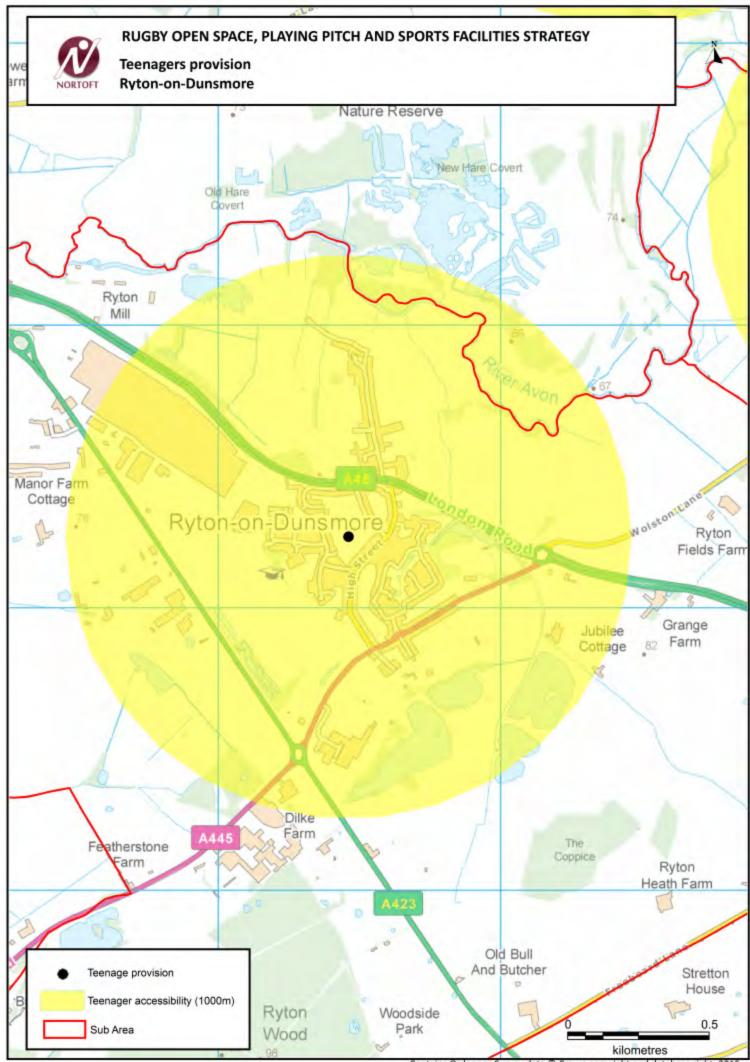
Contains Ordnance Survey data © Crown copyright and database right. 2015



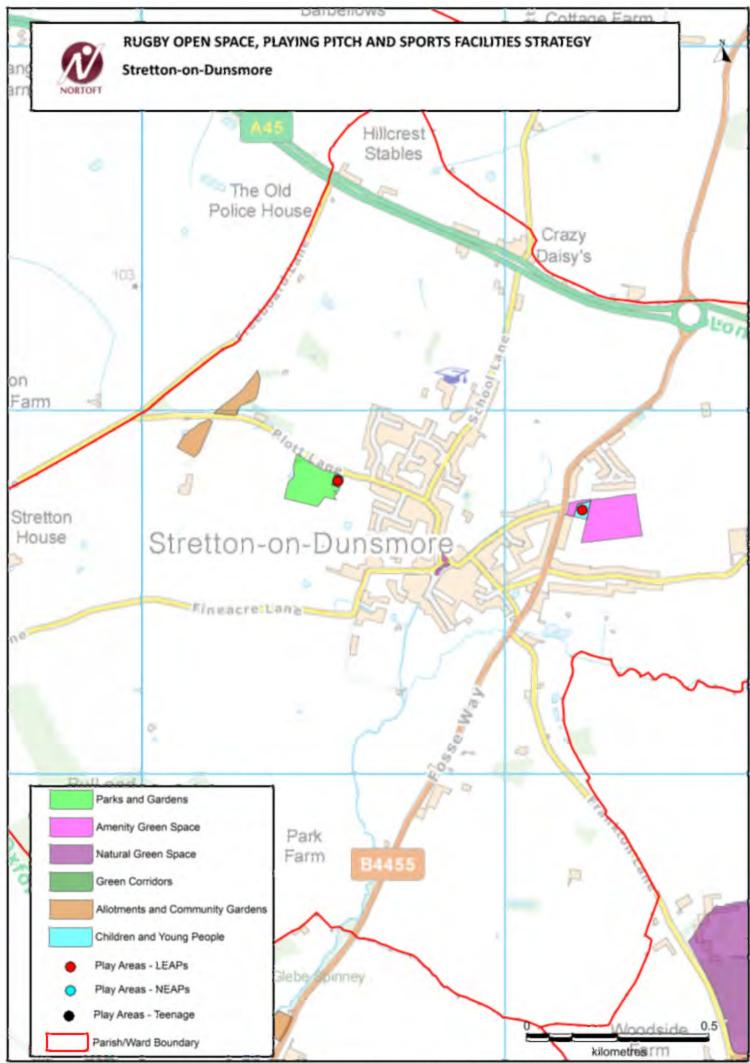
Contains Ordnance Survey data © Crown copyright and database right. 2015



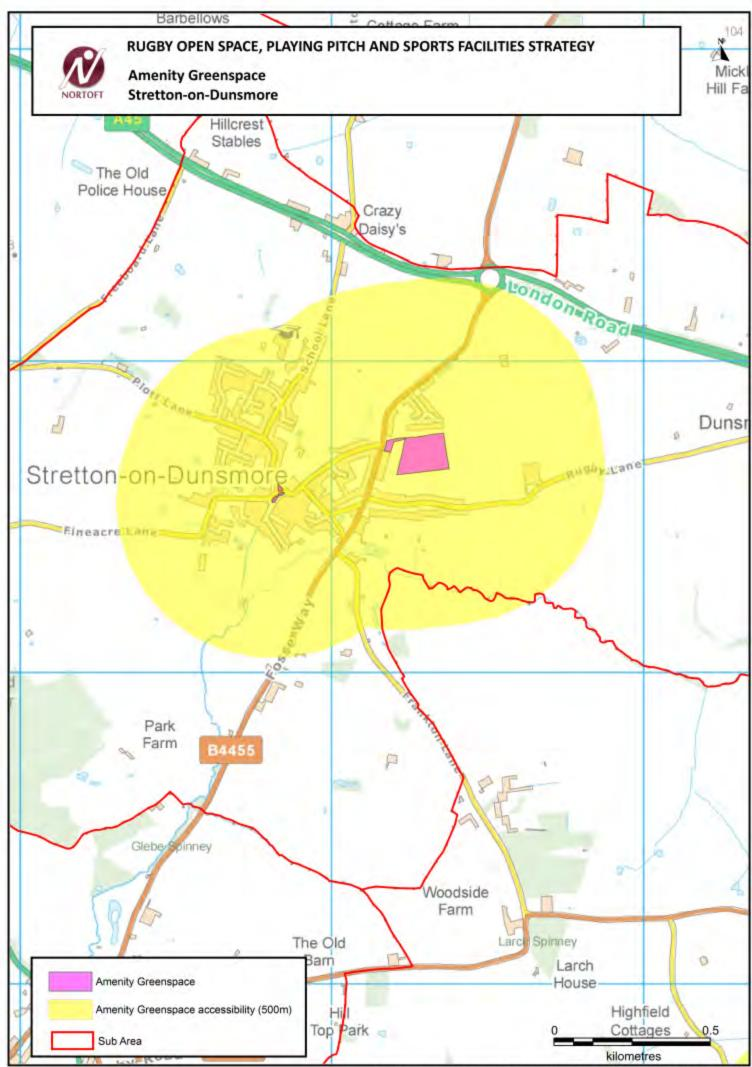
Contains Ordnance Survey data © Crown copyright and database right. 2015



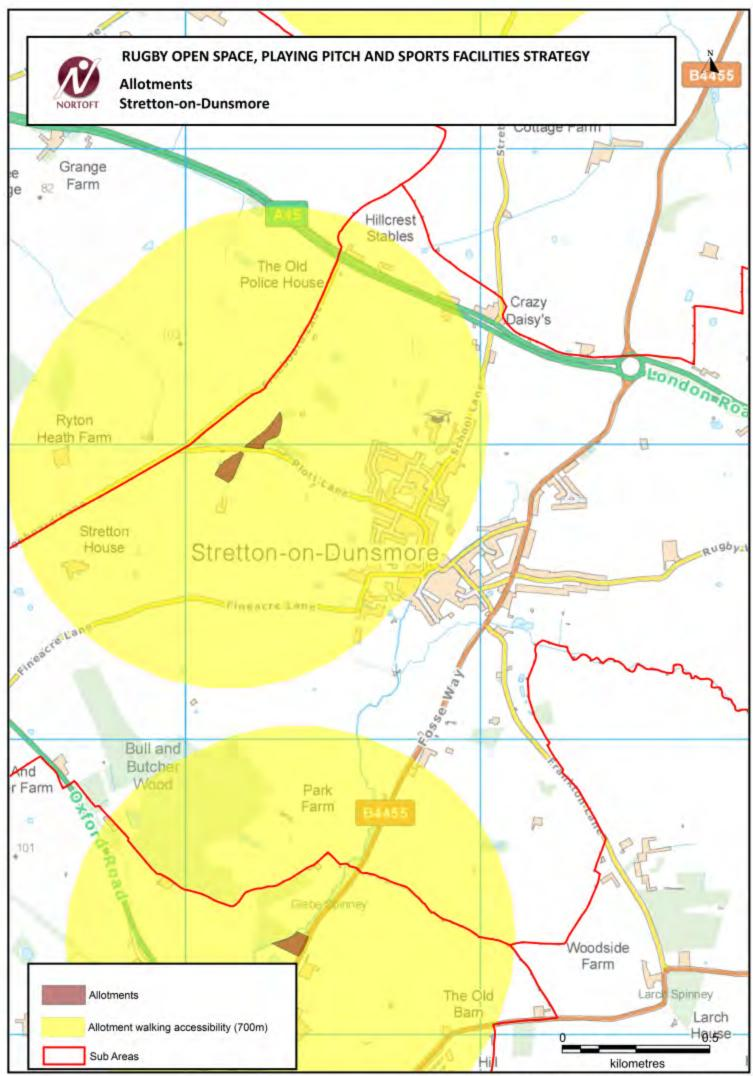
Contains Ordnance Survey data © Crown copyright and database right. 2015



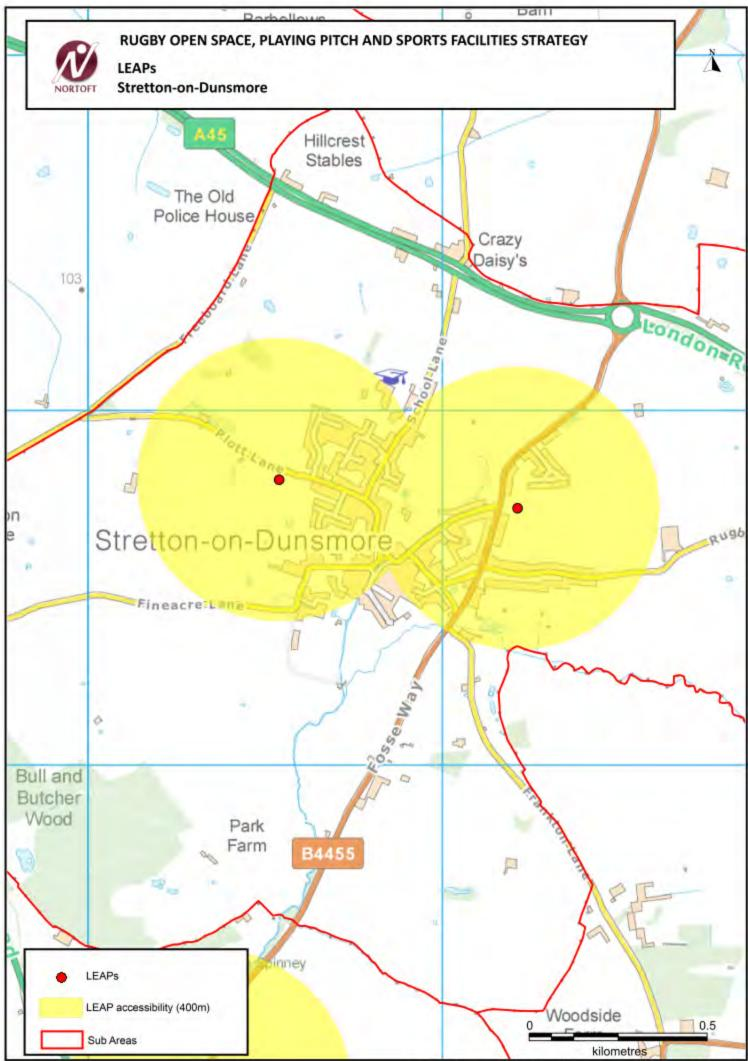
Contains Ordnance Survey data C Crown copyright and database right. 2015



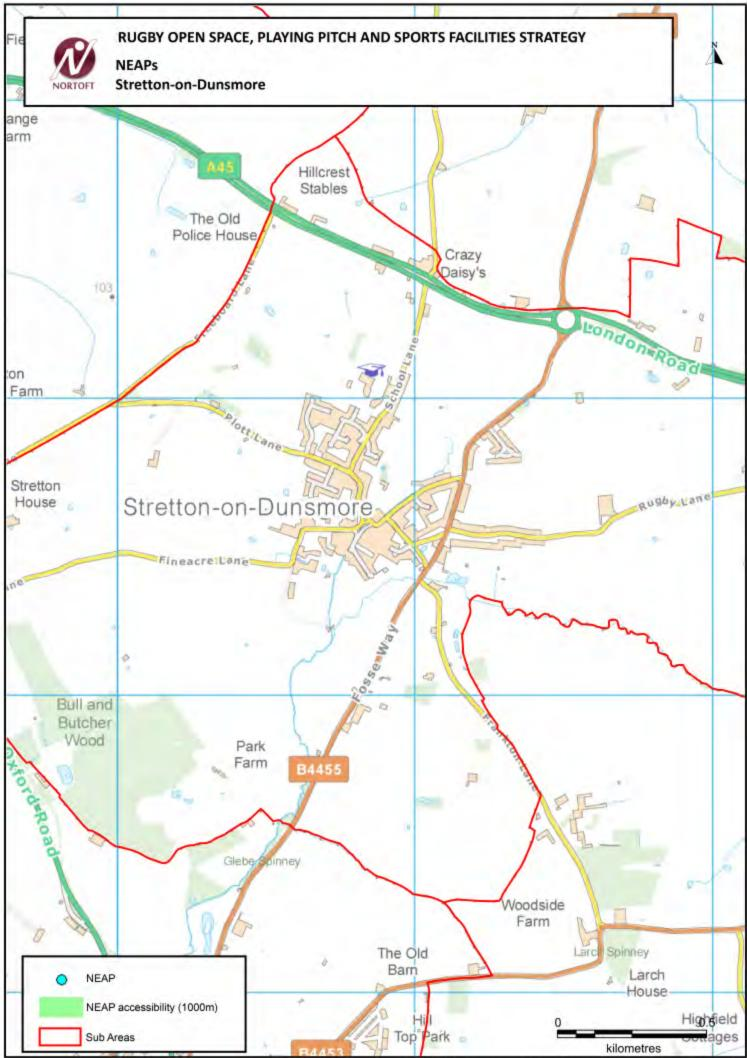
Contains Ordnance Survey data © Crown copyright and database right. 2015



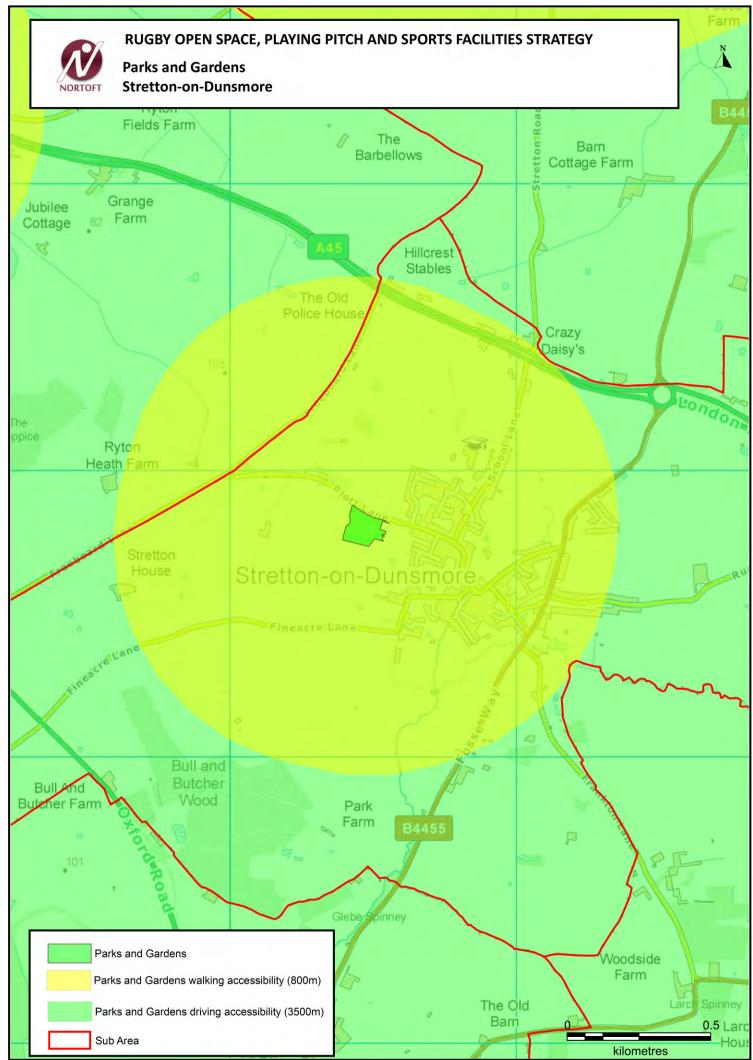
Contains Ordnance Survey data © Crown copyright and database right. 2015



Contains Ordnance Survey data © Crown copyright and database right. 2015



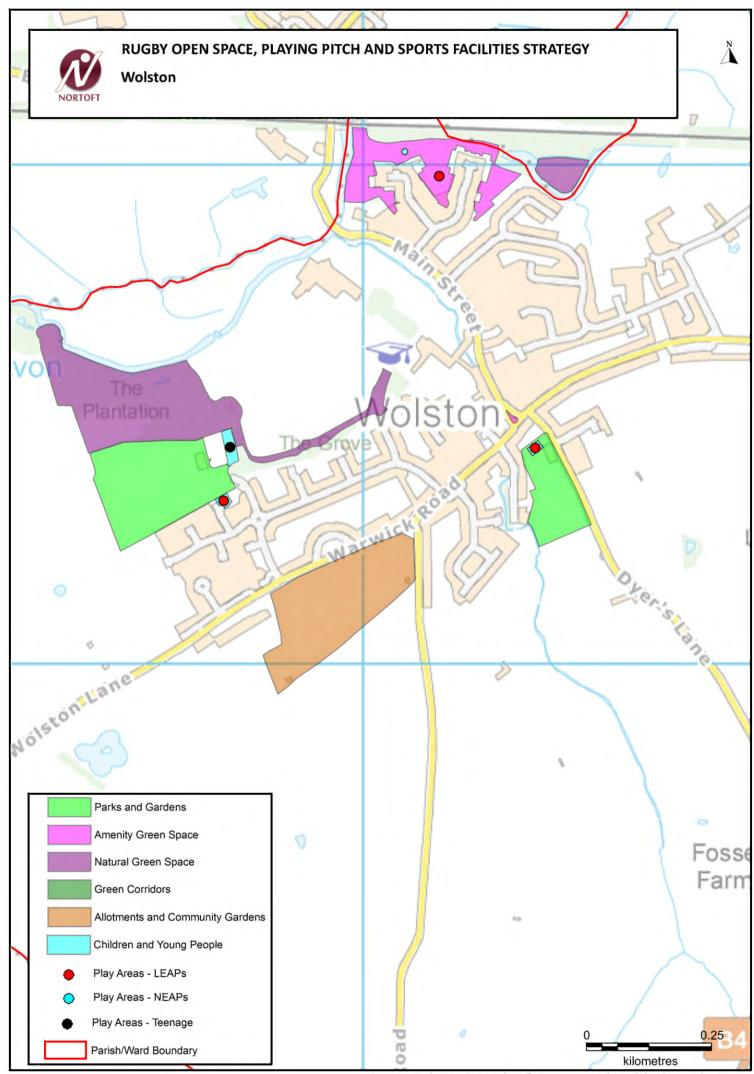
Contains Ordnance Survey data © Crown copyright and database right. 2015



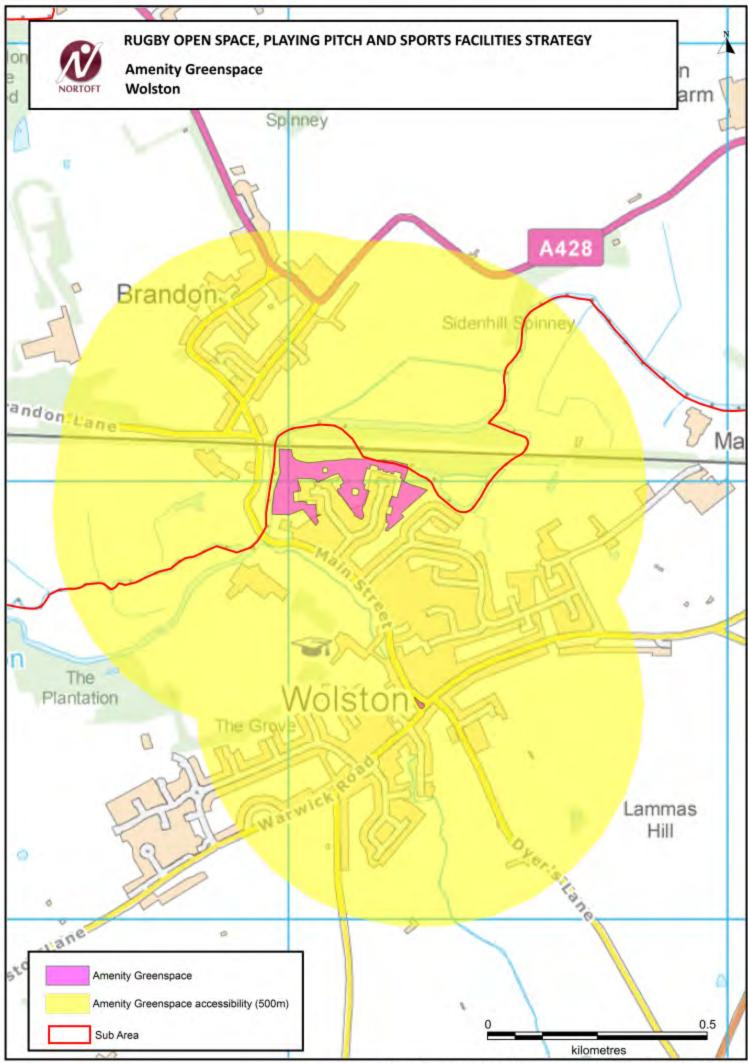
Contains Ordnance Survey data © Crown copyright and database right. 2015



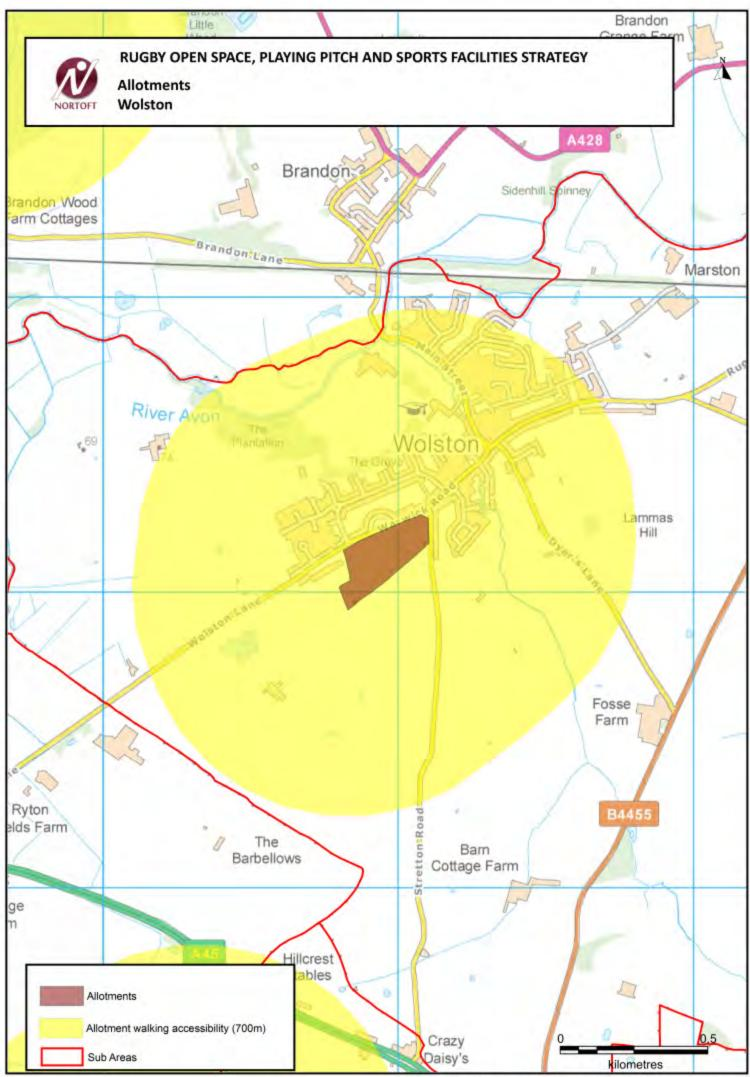
Contains Ordnance Survey data © Crown copyright and database right. 2015



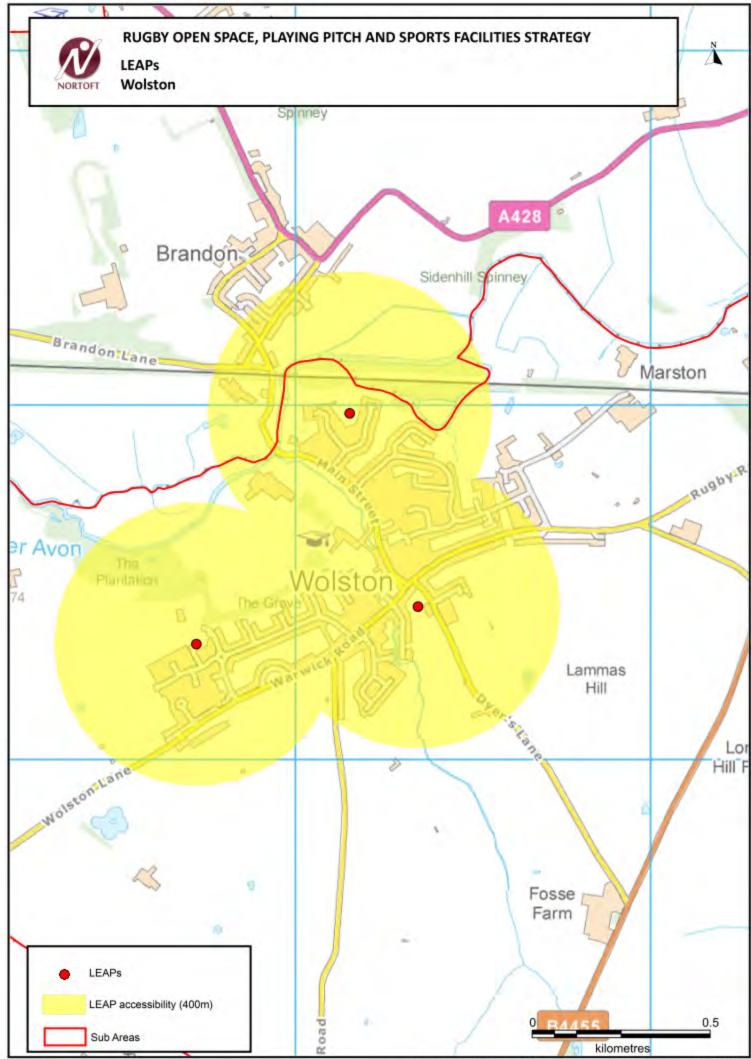
Contains Ordnance Survey data © Crown copyright and database right. 2015



Contains Ordnance Survey data © Crown copyright and database right. 2015



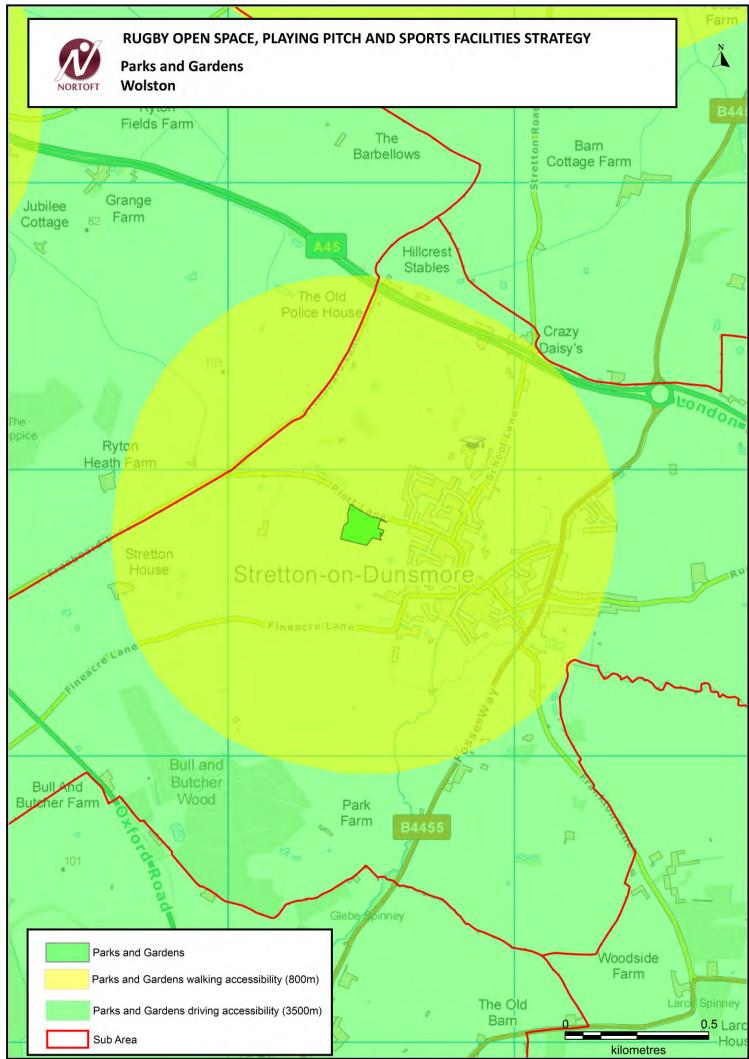
Contains Ordnance Survey data © Crown copyright and database right. 2015



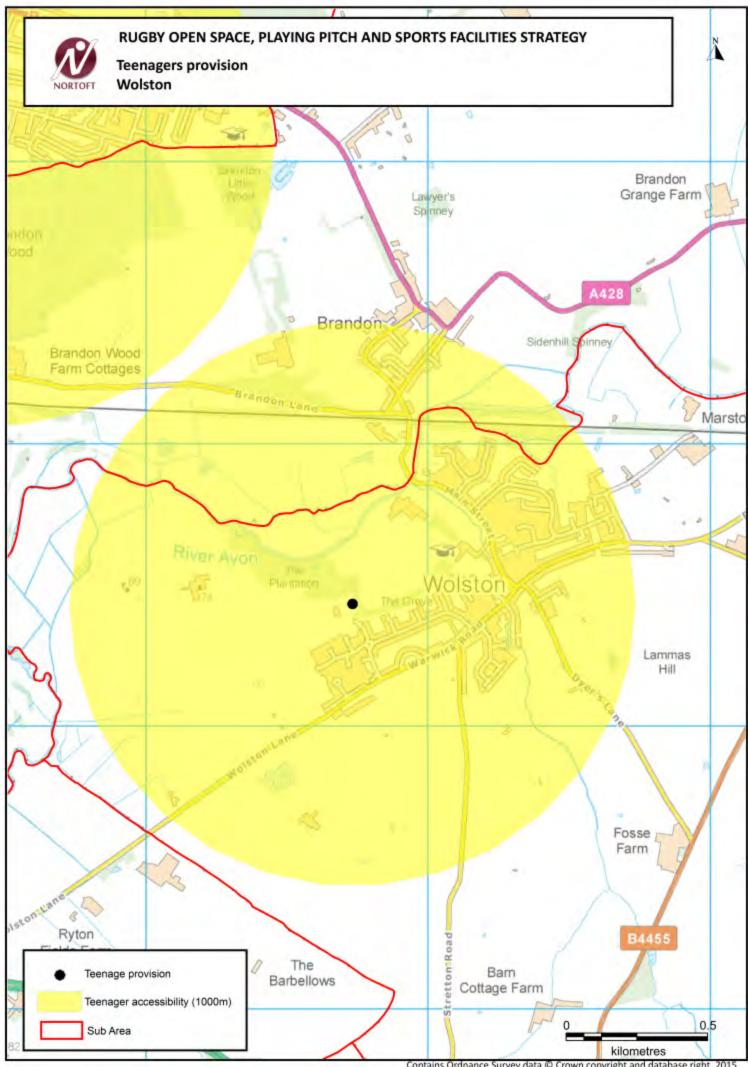
Contains Ordnance Survey data © Crown copyright and database right. 2015



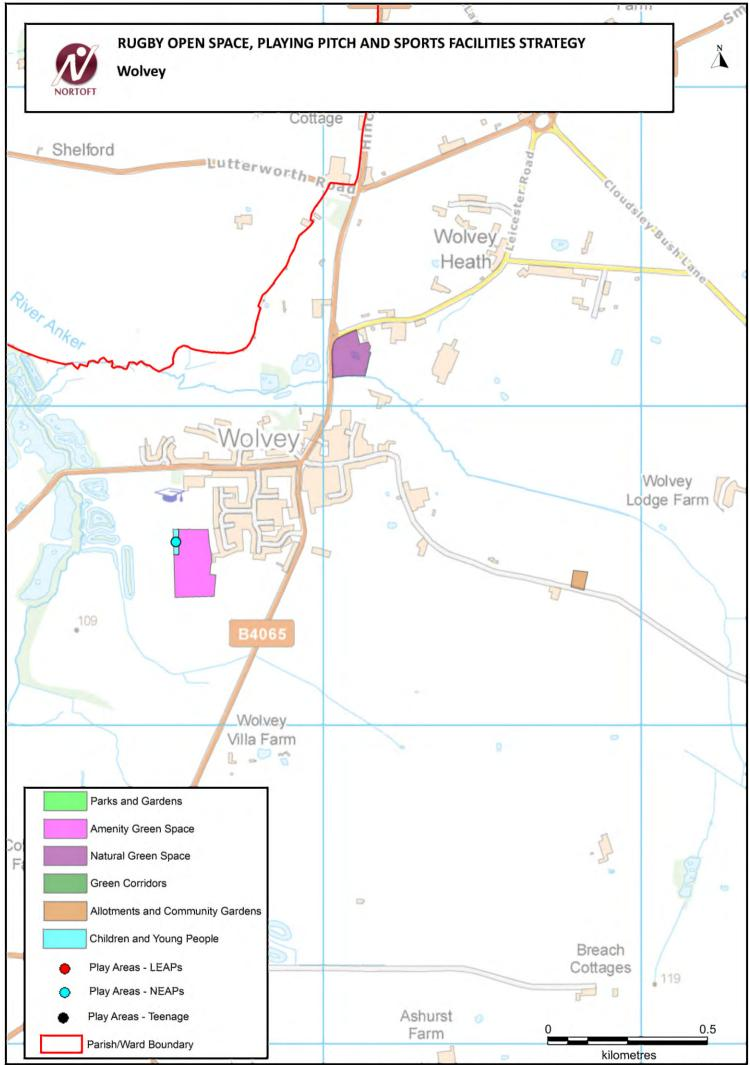
Contains Ordnance Survey data © Crown copyright and database right. 2015



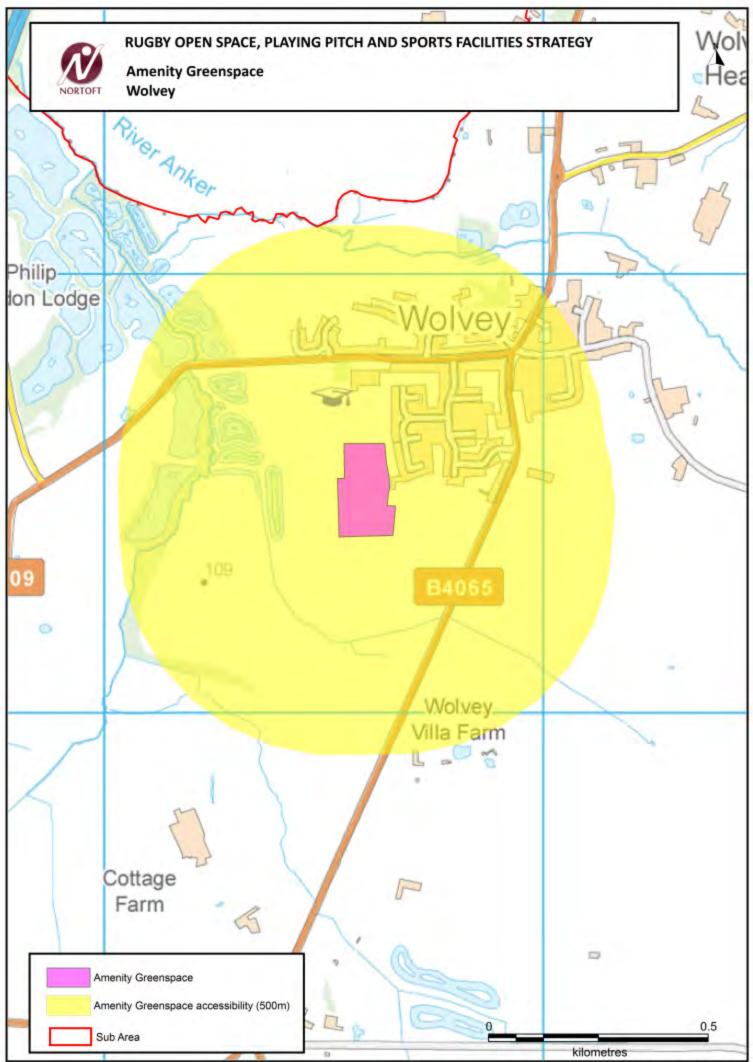
Contains Ordnance Survey data © Crown copyright and database right. 2015



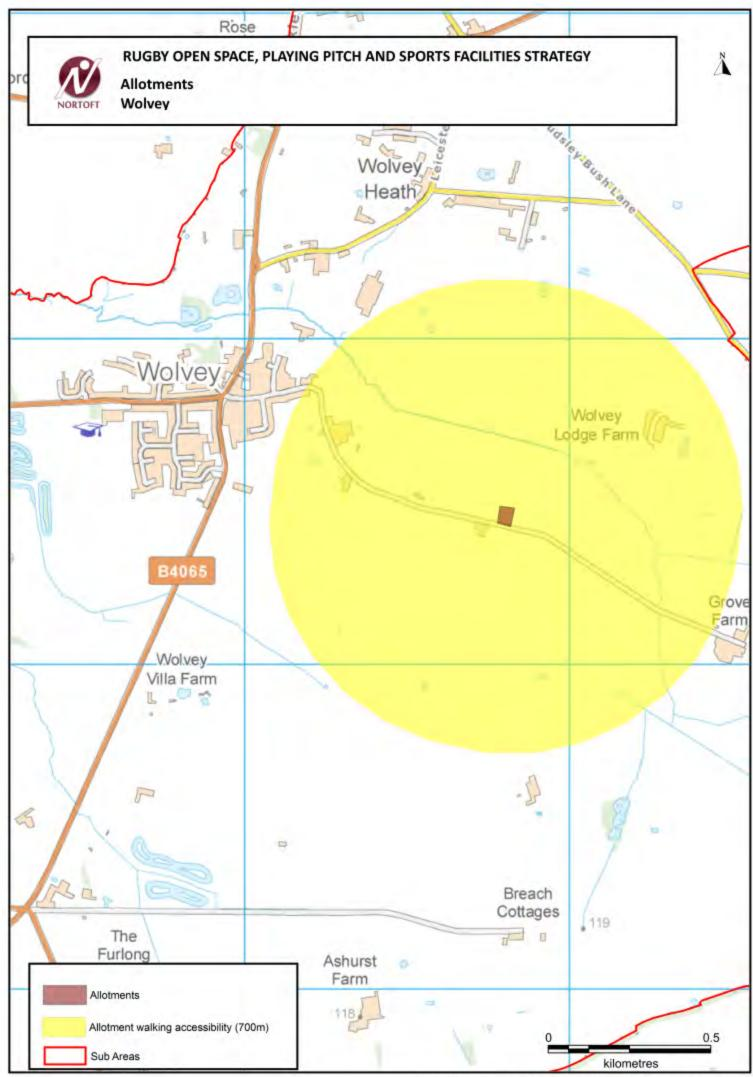
Contains Ordnance Survey data © Crown copyright and database right. 2015



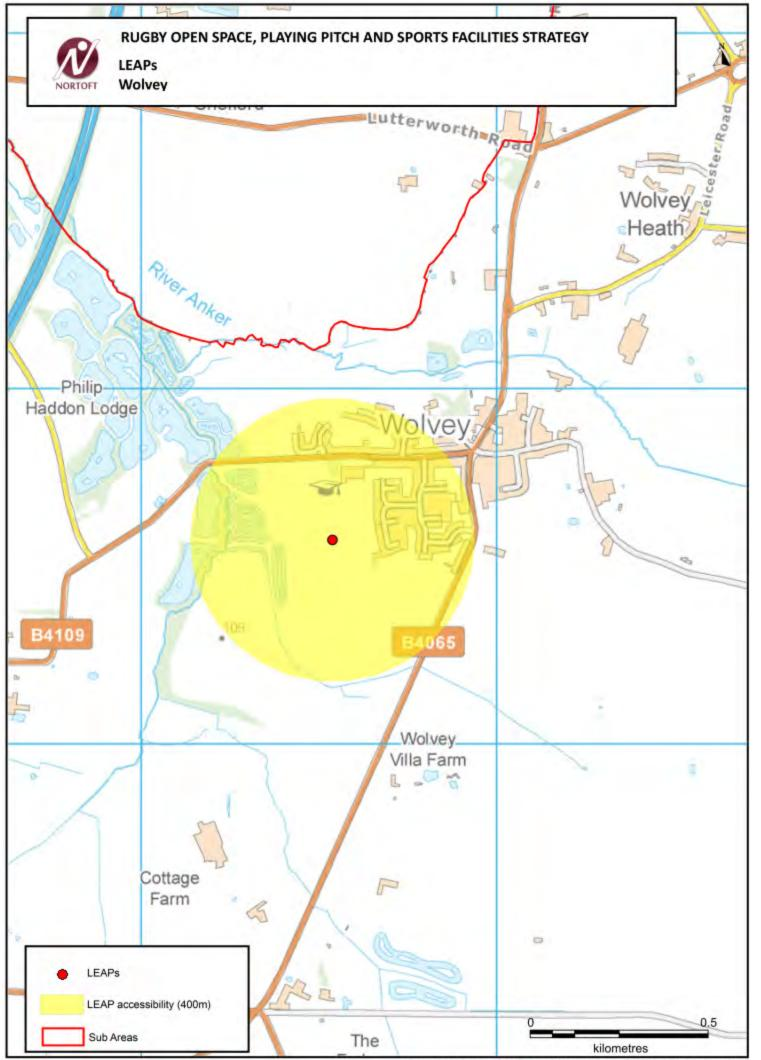
Contains Ordnance Survey data © Crown copyright and database right. 2015



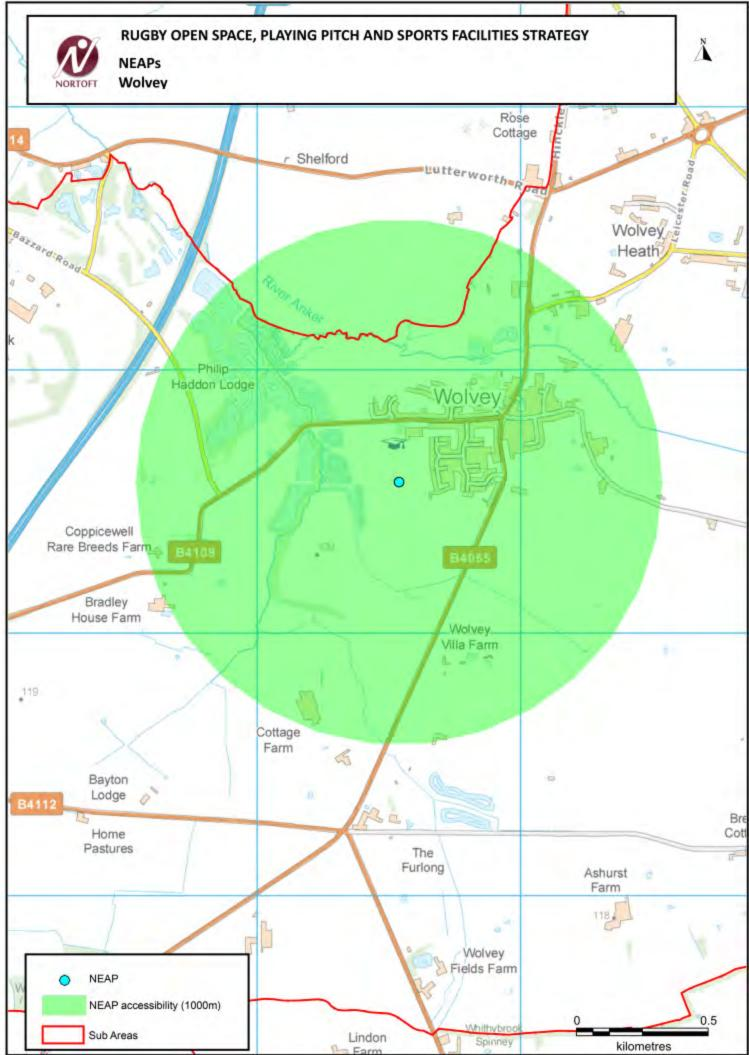
Contains Ordnance Survey data © Crown copyright and database right. 2015



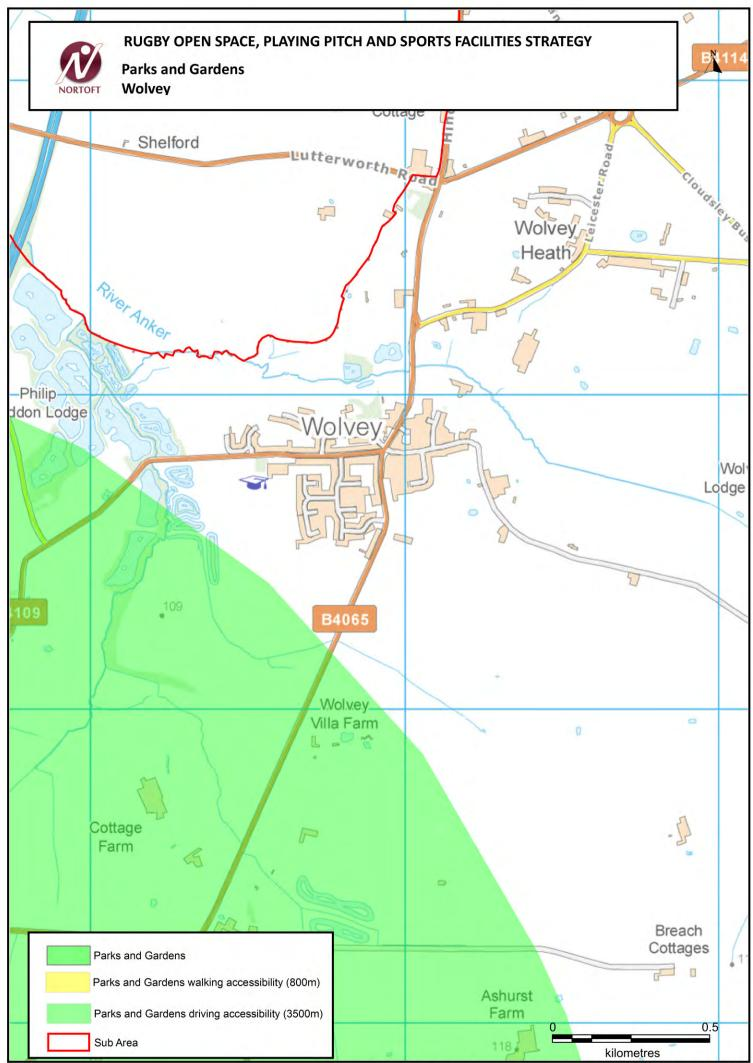
Contains Ordnance Survey data © Crown copyright and database right. 2015



Contains Ordnance Survey data © Crown copyright and database right. 2015



Contains Ordnance Survey data © Crown copyright and database right. 2015



Contains Ordnance Survey data © Crown copyright and database right. 2015



Contains Ordnance Survey data © Crown copyright and database right. 2015

APPENDIX 2

Overview of Play Provision Definitions as outlined by the NPFA (FIT) in the 'Six Acre Standard'

Type of Play Provision	Requirements
Local Area for Play	Minimum activity zone area of 100m ²
(LAP)	Caters for children up to 6 years of age
	Is within 1 minutes' walking time from home
	 Has a buffer zone of 5m minimum depth between the activity zone and the dearest dwelling that faces the LAP. This should include planting to enable children to experience natural scent, colour and texture
	 Is overlooked by nearby houses
	 Gable ends or other exposed walls should be protected from use for ball games by, for example, providing a strip of dense planting of 1m minimum
	depth
	 Is positioned beside a pedestrian pathway on a well-used route
	 Occupies a reasonably flat, well-drained site with grass or a hard surface
	 Contains features that enable children to identify the space as their own domain, e.g. low key games such as hopscotch, a foot-print trail, mushroom style seating etc.
	 Any playground equipment provided must conform to EN 1176
	Contains seating for parents and/or carers
	 Has fencing of at least 600mm in height around the perimeter, with a self-closing pedestrian gate to prevent access by dogs
	 Has a barrier to limit the speed of a child entering or leaving the facility
	Has a sign indicating: the area is solely for use by children, adults are not allowed unless accompanied by children, dogs are excluded
Local Equipped Area for	Minimum activity zone area of 400m ²
Play (LEAP)	Caters for children from 4 to 8 years of age
	 Is within 5 minutes' walking time from home
	• Has a buffer zone of not less than 10m in depth between the edge of the activity zone and the boundary of the nearest dwelling and a minimum of 20m
	between the activity zone and the habitable room façade of the dwelling. This zone should include planting to enable children to experience natural
	scent, colour and texture
	Should not have play equipment overlooking nearby gardens
	 Is positioned beside a pedestrian pathway on a well used route
	 Occupies a well-drained site with a grass or a hard surface and features an appropriate impact-absorbing surface beneath and around the play equipment conforming to EN 1177
	 Contains at least 5 types of play equipment, of which at least 2 are individual pieces, rather than part of a combination multi-play unit. Each type of play equipment should be designed to stimulate one of the following activities: balancing, rocking, climbing/agility, sliding, social play. Additional items
	 may focus upon rotating, swinging, jumping, crawling, viewing, counting or touching The playground equipment must conform to EN 1176
	Contains seating for parents and/or carers
	Contains a litter bin Has adapted appear around the application and block appeared by the range and block appear of 'teg' at 'chaos'
	 Has adequate space around the equipment to enable children to express their general exuberance and play games of 'tag' or 'chase'

-	
	• Has fencing of at least 1m in height around the perimeter of the activity zone, with two outward-opening, self-closing gates, on opposite sides of the
	play area, to deter entry by dogs and to restrict opportunities for bullying
	Has a barrier to limit the speed of a child entering or leaving the facility
	• Has a sign indicating: that the area is solely for the use by children, adults are not allowed unless accompanied by children, dogs are excluded, name
	and telephone number of the operator of the facility to report any incident or damage to the play equipment, and the location of the nearest public
	telephone
Neighbourhood	• Minimum activity zone area of 1000m ² that is divided into two parts; one containing a range of playground equipment and the other having a hard
Equipped Area for Play	surface of at least 465m ² (the minimum area needed to play five-a-side football)
(NEAP)	Caters predominantly for older children
	Is within 15 minutes' walking time from home
	 Has a buffer zone of not less than 30m in depth between the activity zone and the boundary of the nearest dwelling. A greater distance may be needed where purpose-built skateboarding facilities are provided. This zone should include planting to enable children to experience natural scent, colour and texture
	Positioned beside a pedestrian pathway on a well used route
	• Occupies a well drained site with both grass and hard surfaced areas and featuring an appropriate impact-absorbing surface beneath and around the
	play equipment conforming to EN 1177
	 Contains at least 8 types of play equipment, comprising: at least 1 item to stimulate rocking, touch, social or developmental play among younger children; at least 2 items to facilitate sliding, swinging or moderate climbing; and at least 5 items to encourage either more adventurous climbing, single-point swinging, balancing, rotating or gliding (e.g. cableway). At least 3 of these last 5 items should be individual play itmes rather than part of a combination multi-play unit
	The playground equipment must conform to EN 1176
	 Contains seating for parents and/or carers in the vicinity of the play equipment and other seating within the hard-surfaced games area
	Contains litter bins at each access point and in the proximity of each group of seats
	Has a convenient and secure parking facility for bicycles
	Has adequate space around the equipment to enable children to express their general exuberance and play games of 'tag' or 'chase'
	• Has fencing of at least 1m in height around the perimeter of the activity zone, with two outward-opening, self-closing gates on opposite sides of the
	space, to deter entry by dogs and to restrict opportunities for bullying
	 Has a barrier to limit the speed of a child entering or leaving the facility
	• Has a sign to indicate: the area is solely for use by children, adults are not allowed in the equipped space unless accompanied by children, dogs are
	excluded, name and telephone number of the operator of the facility to report any incident or damage to the play equipment, and the location of the nearest public telephone

URBAN		_	
Housing Numbers	100		
Est. Population @ 2.35 people per dwelling	235		
Site sub-area			
Туре	Proposed new quantity standard	Requirement per person (ha)	Requirement For the Development (ha)
Amenity Greenspace	1.1	0.0011	0.2585
Provision for Children and Young People	0.2	0.0002	0.0470
Allotments	0.65	0.00065	0.1528
Parks and Gardens	1.5	0.0015	0.3525
Total	N/A		0.8108

COST

Туре	Open Space	Cost of provision	Overall off site cost	Cost of	Maintainence	Cost of	Total contribution
	Requirement		of provision	maintenance	time period	maintanence	
						provision	
Provision for Children and Young People	0.0470	128.25	£60,277.50	2.91	10	£13,677.00	£73,954.50
Allotments	0.1528	6.33	£9,669.08	0.34	5	£2,596.75	£12,265.83
Parks and Gardens	0.3525	<mark>.</mark> 171	£602,775.00	0.95	10	£33,487.50	£636,262.50
Amenity Greenspace	0.2585	9.69	£25,048.65	0.54	5	£6,979.50	£32,028.15
Sub Total			£697,770.23			£56,740.75	

Total Financial Contribution £754,511

RURAL		_		
Housing Numbers	100			
Est. Population @ 2.35 people per dwelling	235			
Site sub-area				
Туре	Proposed new	Requirement per	Requirement For	
	quantity standard	person (ha)	the Development	
			(ha)	
Amenity Greenspace	0.5	0.0005	0.1175	
Provision for Children and Young People	0.2	0.0002	0.0470	
Allotments	0.8	0.0008	0.1880	
Parks and Gardens	1	0.001	0.2350	
Total	N/A		0.5875	

COST

Туре	Open Space	Cost of provision	Overall off site cost	Cost of	Maintainence	Cost of	Total contribution
	Requirement		of provision	maintenance	time period	maintanence	
						provision	
Provision for Children and Young People	0.0470	128.25	£60,277.50	2.91	10	£13,677.00	£13,677.00
Allotments	0.1880	6.33	£11,900.40	0.34	5	£3,196.00	£15,096.40
Parks and Gardens	0.2350	171	£401,850.00	0.95	10	£22,325.00	£424,175.00
Amenity Greenspace	0.1175	9.69	£11,385.75	0.54	5	£3,172.50	£3,172.50
Sub Total			£413,750.40			£42,370.50	

Total Financial Contribution £456,121